



CRIME IN UTAH 2018

UTAH DEPARTMENT OF PUBLIC SAFETY

BUREAU OF CRIMINAL IDENTIFICATION

JESS L. ANDERSON, COMMISSIONER

GREG WILLMORE, DIRECTOR

Published September 23, 2019

Table of Contents

Table of Contents	1
2018 Crime in Utah Report Introduction	3
Acknowledgements	4
Non-Participating Agencies and County Coverage	7
Crime Factors	8
Index Crimes	9
Summary Based Reporting and National Incident Based Reporting	10
Scoring Offenses	11
2018 Summary Analysis	12
Crime Clock	
Crime Cycle	14
National Incident Based Reporting (NIBRS)	15
National Incident Based Reporting - Acknowledgements	16
Crimes Against Persons	18
Crimes Against Property	26
Crimes Against Society and NIBRS Totals	38
NIBRS Domestic Violence Analysis	49
Group B Arrest Breakdown	53
Clearance Rates	59
Summary Reporting	62
Index Crimes by Agency	63
Arrest Data by Agency	
Arrest Data by Offense	77
Crime Trends	
Homicide	81
Rape	87
Robbery	89
Aggravated Assault	91
Burglary	94
Larceny/Theft	96
Property Stolen and Recovered	
Ten Year Trends	

Index Crimes	
Homicides	
Rapes	
Robberies	
Aggravated Assaults	106
Burglaries	107
Larcenies	108
Motor Vehicle Thefts	109
Hate Crimes	
Officer David Romrell	113
Law Enforcement Officers Killed and Assaulted	114
Law Enforcement Employees per Agency	117
Glossary	124

2018 Crime in Utah Report Introduction

This 2018 Crime in Utah report is published by the Utah Department of Public Safety's Bureau of Criminal Identification (BCI) to give governmental leaders and citizens a better understanding of criminal activity in the state. The report is a compilation of crime data reported by local law enforcement agencies throughout the state. The data is reported under the guidelines of the Uniform Crime Reporting (UCR) program, a national program which uses generic crime definitions to ensure that crime data is comparable across political boundaries. BCI forwards data collected from Utah law enforcement agencies to the FBI, who in turn combines it with data from other states to compile and publish an annual report called Crime in the United States.

UCR data is collected in two formats: "Summary Reporting" (Summary), which has undergone only minor changes since the 1930s, and "National Incident Based Reporting" (NIBRS) which uses computerized data systems to collect more detailed information. 75 agencies in Utah submitted NIBRS data in 2018, accounting for 51.72% of the agencies and covering 74.62% of Utah's population. 53 agencies in Utah (or 36.55%) submitted Summary data, while 17 agencies (or 11.72%) did not submit any data.

In the Summary system, crimes are divided into two categories: *Part I Crimes*, which include criminal homicide (murder, non-negligent manslaughter, and manslaughter by negligence), rape (which is defined by the UCR program as the carnal knowledge of a person, without the consent of the victim, including instances where the victim is incapable of giving consent because of his/her age or because of his/her temporary or permanent mental or physical condition), robbery, aggravated assault, burglary, larceny-theft, motor vehicle theft, and arson; and *Part II Crimes*, which include all other non-traffic crimes. The Part I crimes, except manslaughter by negligence, make up the "crime index" used by the FBI to track our nation's crime situation. Therefore, these crimes are often referred to as "Index Crimes". The number of known offenses and arrests are reported on Part I Crimes, while only arrests are reported on Part II Crimes. If multiple Part I offenses are committed in the same criminal episode, only the most serious offense is reported.

The Part I Crimes are also categorized as *violent crimes* (murder and non-negligent manslaughter, rape, robbery, and aggravated assault) and *property crimes* (burglary, larceny-theft, motor vehicle theft, and arson) for analysis purposes.

The statistics presented in this report are only as accurate as the data provided by the local law enforcement agencies.

Some law enforcement agencies in Utah do not submit their crime statistics to BCI, but forward them directly to the FBI. Such entities include military installations, national parks, and tribal lands. To view the crime statistics for such agencies, please refer to the FBI's *Crime in the United States* publication.

The FBI has made the determination to transition from Summary reporting to solely NIBRS reporting by January 2021.

Acknowledgements

The Department of Public Safety would like to acknowledge and recognize the following law enforcement agencies for their dedication to the UCR NIBRS and Summary programs. Without their efforts to provide BCI with their crime data, this report would not be possible.

Beaver County Agencies

Beaver County Sheriff

Box Elder County Agencies

Box Elder County Sheriff Brigham City PD Garland PD Perry PD Tremonton PD Willard PD

Cache County Agencies

Cache County Sheriff
Cache-Rich Drug Task Force
Logan PD
North Park PD
Smithfield PD
Utah State University PD

Carbon County Agencies

Carbon County Sheriff Helper PD Price PD Utah State University-Eastern PD

Daggett County Agencies

Daggett County Sheriff

Davis County Agencies

Davis County Sheriff
Bountiful PD
Centerville PD
Clearfield PD
Clinton PD
Davis County Task Force
Farmington PD
Kaysville PD
Layton PD
North Salt Lake PD

Sunset PD Syracuse PD West Bountiful PD Woods Cross PD

Duchesne County Agencies

Duchesne County Sheriff Roosevelt PD

Grand County Agencies

Moab PD Grand County Sheriff

Iron County Agencies

Iron County Sheriff Cedar City PD Enoch PD Parowan PD Southern Utah University PD

<u>Juab County Agencies</u>

Juab County Sheriff Nephi PD

Kane County Agencies

Kane County Sheriff Big Water Marshal Kanab PD

Millard County Agencies

Millard County Sheriff

Morgan County Agencies

Morgan County Sheriff

Rich County Agencies

Rich County Sheriff

Salt Lake County Agencies

Unified Police Dept. of Greater Salt Lake * Unified Fire Authority Investigations***
Bluffdale PD

Cottonwood Heights PD

Draper PD

Granite School District PD

Herriman * Murray PD

Salt Lake City PD

Sandy PD

South Jordan PD South Salt Lake PD University of Utah PD

West Jordan PD

Alta Marshal West Valley City PD

San Juan County Agencies

San Juan County Sheriff

Monticello PD

Sanpete County Agencies

Sanpete County Sheriff Ephraim PD Fountain Green PD Gunnison Valley PD Mt. Pleasant PD Spring City PD

Sevier County Agencies

Sevier County Sheriff Richfield PD Salina PD

Summit County Agencies

Summit County Sheriff Park City PD

Tooele County Agencies

Tooele County Sheriff ** Grantsville PD Tooele PD

<u>Uintah County Agencies</u>

Uintah County Sheriff Naples PD Vernal PD

Utah County Agencies

Utah County Sheriff American Fork PD

Brigham Young University PD

Lehi PD
Lindon PD
Lone Peak PD
Mapleton PD
Orem DPS
Payson PD

Pleasant Grove PD

Provo PD Salem PD Santaquin PD Saratoga Springs PD Spanish Fork PD Springville PD

Utah County Attorney Investigations

Division

Utah County Major Crimes Task Force

Utah Valley University PD

Wasatch County Agencies

Wasatch County Sheriff Heber City

Washington County Agencies

Washington County Sheriff
Hurricane PD
La Verkin PD
Santa Clara/Ivins Public Safety
Springdale PD
St. George PD
Washington City PD
Dixie State University PD

Wavne County Agencies

Wayne County Sheriff

Weber County Agencies

Weber County Sheriff
Harrisville PD
North Ogden PD
Ogden PD
Pleasant View PD
Riverdale PD
Roy PD
South Ogden PD
Weber Morgan Narcotics Strike Force
Weber State University PD

State or Other Government Agencies

Utah Division of Wildlife Resources Utah Highway Patrol Utah State Parks and Recreation Utah Transit Authority PD

^{*}Herriman left Unified Police Dept. of Greater Salt Lake and became its own agency in September 2018.

^{**}Wendover left Tooele County Sheriff and became its own agency in 2018.

^{***}Unified Fire Authority Investigations began reporting in October 2018 and only submitted three months of data for 2018.

Non-Participating Agencies and County Coverage

The population represented by the participating agencies listed on the previous pages constitutes 98.88% of the state. The population represented by non-participating agencies constitutes 1.12% of the state.

County	2018 Population	2018 Population Population Covered by Submitting Agency				Population Covered by Submitting Agency Percentage of Population Covered				
Beaver County	6,367	6,367	100.00%							
Box Elder	E 4 004	50.050	00.4604							
County	54,821	53,978	98.46%							
Cache County	126,468	126,468	100.00%							
Carbon County	20,200	17,050	84.41%							
Daggett County	1,026	1,026	100.00%							
Davis County	354,734	354,734	100.00%							
Duchesne County	20,294	20,294	100.00%							
Emery County	9,980	0	0.00%							
Garfield County	5,076	0	0.00%							
Grand County	9,755	9,755	100.00%							
Iron County	51,869	51,778	99.82%							
Juab County	11,433	11,433	100.00%							
Kane County	7,643	7,643	100.00%							
Millard County	12,949	12,949	100.00%							
Morgan County	12,289	12,289	100.00%							
Piute County	1,405	0	0.00%							
Rich County	2,418	2,418	100.00%							
Salt Lake										
County	1,154,431	1,154,431	100.00%							
San Juan County	15,478	11,741	75.86%							
Sanpete County	30,435	27,611	90.72%							
Sevier County	21,452	20,405	95.12%							
Summit County	41,930	39,704	94.69%							
Tooele County	69,044	66,903	96.90%							
Uintah County	35,669	35,669	100.00%							
Utah County	621,680	621,680	100.00%							
Wasatch County	33,637	33,637	100.00%							
Washington	450.46	4.5	00.050							
County	170,464	167,515	98.27%							
Wayne County	2,720	2,720	100.00%							
Weber County	255,438	255,438	100.00%							
State Totals	3,161,105	3,125,636	98.88%							

Non-Participating Agencies							
County	Agency						
Box Elder	Mantua PD						
	Wellington						
Carbon	PD						
	East Carbon						
Carbon	PD						
	Emery County						
Emery	Sheriff						
	Garfield						
Garfield	County Sheriff						
Garfield	Panguitch PD						
	Brian Head						
Iron	Marshal						
	Iron County						
Iron	Task Force						
	Piute County						
Piute	Sheriff						
San Juan	Blanding PD						
Sanpete	Fairview PD						
Sanpete	Moroni PD						
Sevier	Aurora PD						
Summit	Kamas PD						
Tooele	Wendover PD						
Tooele	Stockton PD						
Washington	Hildale PD						

Crime Factors

In order to produce a meaningful statistical profile of crime within the State of Utah, each law enforcement agency is asked to participate in the UCR program, reporting data on crimes that became known to law enforcement within their jurisdiction. Utah uses the same offense classifications used in the national UCR program so that the resulting crime statistics are comparable to those compiled across the nation.

In the UCR program, crimes are divided into two categories: Part I Crimes (or "Index Crimes"), which include homicide and non-negligent manslaughter, rape, robbery, aggravated assault, burglary, larceny, motor vehicle theft, and arson; and Part II crimes, which include all other non-traffic offenses. Only arrest data is collected on the Part II crimes.

Crime rates in this publication are based on the stable population of the municipality. Although transient populations definitely impact the volume and nature of crime, it is impractical to base crime rate calculations on these fluctuating populations. Therefore, a municipality with high transient populations may have a higher crime rate than another municipality of similar size. *Characteristics of the community influence criminal activity and should be considered when attempting to interpret crime statistics presented herein.* Below are some factors which will affect the type and volume of crime that occurs and is subsequently reported in a given location.

- Density and size of the population of the community and of the surrounding area.
- Relative stability of the population, including seasonal, commuter, and other transient populations.
- Composition of the population, particularly with reference to age, sex, and socioeconomic status.
- Economic status, including job availability and mores of the population.
- Climate, including seasonal weather conditions.
- Cultural conditions such as educational levels, recreational opportunities, and religious characteristics.
- Effective strength of law enforcement, including cooperation of neighboring agencies, reservations and federal law enforcement agencies.
- Administrative and investigative emphasis and efficiency of the local law enforcement agency, including the degree of adherence to crime reporting standards.
- Policies of other components of the criminal justice system (i.e., prosecutorial, judicial, correctional, and probational).
- Attitudes of the public toward law enforcement and their crime reporting practices.

This report reflects crime in Utah as far as it is completely and accurately reported by local law enforcement agencies to the Utah Bureau of Criminal Identification.

Index Crimes

Data for "Index Crimes by Agency" is compiled from information that local agencies submit to BCI. Refer to the Glossary section for definitions of the offenses listed below. Offenses are defined according to the FBI UCR definitions, which may vary from state or local crime statutes.

Law enforcement agencies (state, county, and city) report the number of offenses that become known to them in the following crime categories:

- 1. Criminal Homicide
 - a. Murder and Non-Negligent Manslaughter
 - b. Manslaughter by Negligence (not an Index Crime)
- 2. Rape
 - a. Rape
 - b. Attempts to Commit Rape
 - c. Historical Rape
- 3. Robbery
 - a. Firearm
 - b. Knife or Cutting Instrument
 - c. Other Dangerous Weapon
 - d. Strong-Arm (Hands, Fists, Feet, etc.)
- 4. Assault
 - a. Firearm
 - b. Knife or Cutting Instrument
 - c. Other Dangerous Weapon
 - d. Hands, Fists, Feet, etc. (Aggravated Injury)
 - e. Simple Assault (not an Index Crime)
- 5. Burglary
 - a. Forcible Entry
 - b. Unlawful Entry No Force
 - c. Attempted Forcible Entry
- 6. Larceny-Theft
- 7. Motor Vehicle Theft
 - a. Autos
 - b. Trucks and Buses
 - c. Other Vehicles
- 8. Arson
- 9. Human Trafficking, Commercial Sex Acts
- 10. Human Trafficking, Involuntary Servitude

Summary Based Reporting and National Incident Based Reporting

Law enforcement agencies submit their statistical information in one of two different formats: the older "Summary Reporting" system and "National Incident Based Reporting" which is also referred to as "IBR" or "NIBRS".

Generally, offenses of law occur singly as opposed to many being committed simultaneously. In these single-offense situations it must be decided whether the crime was one of the "Index Crimes"; if so, the offense is scored accordingly (homicide, rape, robbery, etc.). However, if several offenses are committed at the same time by a person or a group of persons, depending on which type of UCR reporting an agency participates in may vary the data collected. For example, during a convenience store robbery the store clerk is killed, a customer assaulted, merchandise stolen, and a customer's car stolen. Agencies that submit their data using the Summary method must report this crime under the guidelines of the FBI's hierarchy rule, in which only the most serious offense is counted and the others are ignored for statistical reporting purposes. In the example above, only the murder of the clerk would be counted in the agency's UCR statistics and for statistical reporting purposes it would be as if the other crimes did not occur.

Agencies utilizing the NIBRS method do not use the hierarchy rule, so all criminal events in an incident are counted statistically. In the example above, the homicide, the assault, the theft, and the motor vehicle theft are all counted.

The data shown in the section "Index Crimes by Agency" reports the statistics for all agencies *as if they were all reporting using the Summary format.* The data from the NIBRS agencies is converted into Summary data that the agency would have reported had it been a Summary agency. The uniformity in reporting allows for more direct comparisons between agencies.

When viewing the data for the NIBRS agencies, starting on page 16, keep in mind that direct comparisons between the "Index Crimes by Agency" and the NIBRS data cannot be made because of the different nature of their methodologies. If an agency submits data using the NIBRS format, the data seen for that agency in the NIBRS section is more accurate than the data seen for that same agency in the "Index Crimes by Agency" section.

Scoring Offenses

Using the Summary format, only those offenses *that became known to law enforcement* for Part I Crimes and simple assault are counted under the UCR program. The method of scoring offenses varies with the type of crime committed.

For murder and non-negligent manslaughter, negligent manslaughter, rape, aggravated assault and simple assault, one offense is scored for each victim, regardless of the number of offenders involved. For example, two offenders could be involved in the murder of one victim and in this case only one murder would be scored. If one offender murdered two victims, two homicides would be scored.

For robbery and larceny, one offense is scored for each distinct operation which is separate in time and place. The number of victims in any one operation does not determine the number of offenses. For example, if seven patrons in a bar are robbed, only one robbery is scored.

For burglary, one offense is scored for each structure which is illegally entered.

For motor vehicle theft, one offense is scored for each vehicle stolen.

In the Summary Reporting system, arrest data is counted for 29 "Part II Crimes". Part II Crimes include, but are not limited to, drug offenses, DUI, forgery, counterfeiting, fraud, etc. The Summary Reporting system only counts the number of persons arrested. The hierarchy rule is also applied to scoring the arrests. If one person is arrested for homicide, rape, motor vehicle theft, possession of narcotics and weapon law violations, only the arrest for the homicide is counted, as that is the most serious crime.

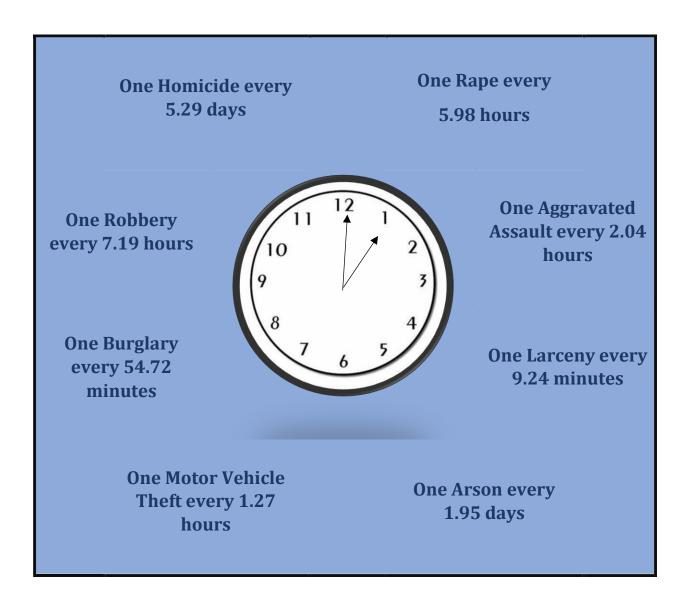
2018 Summary Analysis

The population figures used in this report are based on data received from the U.S. Census Bureau. The U.S. Census Bureau's website for population totals and the methodology used is located here: https://www.census.gov/quickfacts/fact/table/UT/PST045217

- In 2018, a total of 80,622 index crimes were committed, which indicates an 11.97% decrease in the overall number of index crimes from 2017.
- The overall number of violent crimes increased 0.36%. Violent Crime changes were as follows: Homicides decreased by 8.00%, Rapes increased by 4.49%, Robberies decreased by 16.96%, and Aggravated Assaults increased by 5.33%.
- Total property crime decreased by 12.99%. Burglary saw a decrease of 16.42%, Motor Vehicle Theft decreased by 17.15%, Arson decreased by 15.38%, and Larceny saw a decrease by 11.83%.
- Firearms were used in 40.63% of the homicides reported.
- 15.69% of the homicides reported involved family relationships, while 84.31% did not.
- The value of property reported stolen in 2018 amounted to \$123,519,149. Of that amount \$38,213,336 was recovered, indicating a 30.94% recovery rate.
- Residential burglaries accounted for approximately 64.77% of all burglaries. Of all residential burglaries, approximately 60.29% were known to be committed during daytime hours (6:00 am to 6:00 pm), 34.50% were known to be committed during nighttime hours (6:00 pm to 6:00 am), and the time of day could not be established for approximately 5.21% of reported residential burglaries.
- Reported hate crimes increased from 35 in 2017 to 52 in 2018, a 48.57% increase.
- There were 111,836 arrests reported in 2018. This is a 4.25% decrease from 2017.

Crime Clock


The Crime Clock should be viewed with care. Being an aggregate representation of UCR Summary data, it is designed to convey the annual reported crime experience by showing the relative frequency in occurrence of the Index Crimes (also known as Part I Crimes). This mode of display should not be taken to imply regularity in the commission of the Part I Offenses; rather, it represents the annual ratio of crime to fixed time intervals.



On average, one Index Crime is reported every 6.52 minutes in the state of Utah.

Crime Cycle

The Crime Cycle should be viewed with care. Being an aggregate representation of UCR Summary data, it is designed to convey the annual reported crime experience by showing the relative frequency in occurrence of the Index Crimes (Part I Crimes). This mode of display should not be taken to imply regularity in the commission of the Part I Offenses; rather, it represents the annual ratio of crime to fixed time intervals.



Average number of Index Crimes reported in a 24-hour period in the state of Utah.

National Incident Based Reporting (NIBRS)

The concept of National Incident Based Reporting, also referred to as IBR or NIBRS, was developed by the FBI in the 1980s to provide more comprehensive data for the management of crime in our society. In a NIBRS system, computerized data systems are utilized to collect more detailed information about the crimes that occur. The availability of detailed information stored in a law enforcement agency's records management system database makes for a more comprehensive analysis of criminal activity. The Utah Incident Based Reporting System was implemented in 1991; 75 Utah agencies submitted NIBRS data for this report. The data accepted by the Utah repository is also forwarded to the FBI's NIBRS repository where it is used to depict criminal activity nationwide.

The data from the NIBRS system is not directly comparable to the data from the Summary reports. Information about each incident and arrest is collected for 24 offense categories comprised of 52 Group A offenses. All offenses that occur in a criminal episode are reported, not just the most serious offense (as opposed to the "hierarchy rule" outlined on page 10). Only arrest data is collected for 10 Group B crimes.

Summary mostly gathers information on the eight "Index Crimes" listed on page 9. NIBRS gathers the "Index Crimes" as well as the following information:

Group A										
Crimes Against	Crimes Against	Crimes Against								
Murder	Robbery	Drug / Narcotic								
Negligent	Burglary/Breaking &	Drug Equipment								
Forcible Rape	Larceny / Theft Offenses	Gambling Offenses								
Forcible Sodomy	Motor Vehicle Theft	Pornography								
Sexual Assault	Arson	Prostitution Offenses								
Forcible Fondling	Destruction of Property	Weapon Law								
Aggravated Assault	Counterfeiting / Forgery									
Simple Assault	Fraud Offenses									
Intimidation	Embezzlement									
Kidnapping	Extortion / Blackmail									
Incest	Bribery									
Statutory Rape	Stolen Property Offenses									

Group B Arrests								
Offense								
Bad Checks	Nonviolent Family Offenses							
Curfew / Loitering /	Liquor Law Violations							
Disorderly	Peeping Tom							
DUI	Trespass of Real							
Drunkenness	All Other Offenses							

National Incident Based Reporting - Acknowledgements

Converting to NIBRS requires much planning, work, and patience. BCI appreciates the following agencies which have made the commitment to participate in the NIBRS program:

Bluffdale PD Bountiful PD

Brigham Young University PD Cache-Rich Drug Task Force

Carbon County Sheriff

Centerville PD Clearfield PD Clinton PD

Daggett County Sheriff **
Davis County Sheriff
Davis County Task Force
Dixie State University PD

Draper PD

Duchesne County Sheriff

Ephraim PD
Farmington PD
Grantsville PD
Harrisville PD
Helper PD
Hurricane PD
Kanab PD

Kane County Sheriff

Kaysville PD La Verkin PD Layton PD Lindon PD Logan PD

Millard County Sheriff

Moab PD

Morgan County Sheriff Mount Pleasant PD

Murray PD Naples PD North Ogden PD North Salt Lake PD

Ogden PD

Pleasant Grove PD Pleasant View PD

Price PD

Provo PD Riverdale PD Roosevelt PD Roy PD

Salt Lake City PD

Sandy PD

Santa Clara/Ivins Public Safety

Saratoga Springs PD South Jordan PD South Ogden PD South Salt Lake PD

Southern Utah University PD

Spanish Fork PD Springdale PD St. George PD Sunset PD Syracuse PD

Uintah County Sheriff

Unified Police Dept. of Greater Salt Lake * Utah Division of Wildlife Resources

Utah County Sheriff Utah Highway Patrol

Utah State Parks and Recreation

Utah State University PD Utah Transit Authority PD

Vernal PD

Wasatch County Sheriff Washington City PD

Washington County Sheriff Wayne County Sheriff Weber County Sheriff

Weber Morgan Narcotics Strike Force

West Bountiful PD West Jordan PD West Valley City PD Woods Cross PD

^{*} Herriman left Unified Police Dept. of Greater Salt Lake and became its own agency in September 2018.

^{**} Daggett County Sheriff submitted seven months of data.

Crimes Against Persons

In this table certain categories of crimes against people are grouped together. The following indicates what offenses are counted for that category (see Glossary for definitions of the offenses):

- Assault Offenses: Counts the victims of aggravated assault and simple assault.
- Sex Offenses: Counts the victims of rape, sodomy, sexual assault with an object, and fondling.
- Sex Offenses (Non-Forcible): Counts the victims of incest and statutory rape.

NIBRS Crimes Against Persons Table One									
Agency Name	Aggravated Assault	Simple Assault	Intimidation	Assault Offenses Total	Murder & Nonnegligent Manslaughter	Negligent Manslaughter	Homicide Offenses Total*	Kidnapping/Abduction	
LOGAN PD	27	200	60	287	1	0	1	6	
UTAH STATE UNIVERSITY PD	0	2	4	6	0	0	0	0	
CACHE-RICH DRUG TASK FORCE	0	0	0	0	0	0	0	0	
CACHE COUNTY TOTAL	27	202	64	293	1	0	1	6	
CARBON COUNTY SHERIFF	2	44	0	46	0	0	0	1	
PRICE PD	20	82	9	111	0	0	0	0	
HELPER PD	4	10	1	15	0	0	0	0	
CARBON COUNTY TOTAL	26	136	10	172	0	0	0	1	
DAGGETT COUNTY SHERIFF	0	0	0	0	0	0	0	0	
DAGGET COUNTY TOTAL	0	0	0	0	0	0	0	0	
	ı								
CLEARFIELD PD	23	203	30	256	0	0	0	3	
SYRACUSE PD	7	53	34	94	0	0	0	2	
CLINTON PD	7	61	26	94	1	0	1	1	
WOODS CROSS PD	4	58	13	75	0	0	0	2	
WEST BOUNTIFUL PD	4	44	1	49	0	0	0	3	
SUNSET PD	7	33	16	56	0	0	0	1	
NORTH SALT LAKE PD	9	101	26	136	1	0	1	2	
KAYSVILLE PD	5	49	17	71	0	0	0	4	
DAVIS COUNTY TASK FORCE	0	0	0	0	0	0	0	0	
CENTERVILLE PD	5	46	6	57	0	0	0	7	
LAYTON PD	51	378	322	751	1	1	2	5	
DAVIS COUNTY SHERIFF	21	91	27	139	0	0	0	8	

NIRRS C	rimas Ac	gainst Pers		n Otan 2013	o remines	7 igan	136 1 61301	15
Agency Name	Aggravated Assault	Simple Assault	Intimidation	Assault Offenses Total	Murder & Nonnegligent Manslaughter	Negligent Manslaughter	Homicide Offenses Total*	Kidnapping/Abduction
	A			Ass	Mur	Neg	Homi	Kidr
FARMINGTON PD	6	71	12	89	0	0	0	2
BOUNTIFUL PD	10	134	37	181	1	0	1	3
DAVIS COUNTY TOTAL	159	1,322	567	2,048	4	1	5	43
ROOSEVELT PD	6	163	3	172	0	0	0	4
DUCHESNE COUNTY SHERIFF	23	82	7	112	2	0	2	1
DUCHESNE COUNTY TOTAL	29	245	10	284	2	0	2	5
MOAB PD	19	86	8	113	1	0	1	3
GRAND COUNTY TOTAL	19	86	8	113	1	0	1	3
SOUTHERN UTAH UNIVERSITY PD	0	1	0	1	0	0	0	0
IRON COUNTY TOTAL	0	1	0	1	0	0	0	0
KANAB PD	2	8	4	14	0	0	0	0
KANE COUNTY SHERIFF	6	15	1	22	0	0	0	0
KANE COUNTY TOTAL	8	23	5	36	0	0	0	0
MILLARD COUNTY SHERIFF	16	74	35	125	0	0	0	3
MILLARD COUNTY TOTAL	16	74	35	125	0	0	0	3
MORGAN COUNTY SHERIFF	3	6	0	9	0	0	0	2
MORGAN COUNTY TOTAL	3	6	0	9	0	0	0	2
UTAH TRANSIT AUTHORITY POLICE DEPARTMENT	12	120	17	149	0	0	0	0
UTAH DIVISION OF WILDLIFE RESOURCES	0	1	1	2	0	0	0	0
UTAH STATE PARKS AND RECREATION	1	15	1	17	0	0	0	0
UTAH HIGHWAY PATROL	36	263	8	307	0	0	0	6
STATE AGENCY TOTAL	49	399	27	475	0	0	0	6
WEST VALLEY CITY PD	499	1,236	350	2,085	7	1	8	116
SALT LAKE CITY PD	698	2,882	687	4,267	10	0	10	124
UNIFIED POLICE DEPT. OF GREATER SALT LAKE	337	1,264	696	2,297	4	1	5	19

NADDO O				n Utah 201	o (Cililles	Agaii	ist reisui	13
NIBRS C	rimes Ag	gainst Per	sons Tat	ole One			¥	
Agency Name	Aggravated Assault	Simple Assault	Intimidation	Assault Offenses Total	Murder & Nonnegligent Manslaughter	Negligent Manslaughter	Homicide Offenses Total*	Kidnapping/Abduction
MURRAY PD	104	351	142	597	1	0	1	5
BLUFFDALE PD	10	30	5	45	0	0	0	3
DRAPER PD	38	185	70	293	0	0	0	16
SOUTH JORDAN PD	38	313	144	495	1	0	1	15
SOUTH SALT LAKE PD	109	456	52	617	6	1	7	6
WEST JORDAN PD	169	674	229	1,072	1	0	1	37
SANDY PD	72	536	117	725	0	0	0	43
SALT LAKE COUNTY TOTAL	2,074	7,927	2,492	12,493	30	3	33	384
EPHRAIM PD	7	26	1	34	0	0	0	0
MT. PLEASANT PD	2	9	0	11	0	0	0	0
SANPETE COUNTY TOTAL	9	35	1	45	0	0	0	0
GRANTSVILLE PD	16	88	5	109	0	0	0	13
TOOELE COUNTY TOTAL	16	88	5	109	0	0	0	13
VERNAL PD	20	103	16	139	1	0	1	2
UINTAH COUNTY SHERIFF	19	122	11	152	1	0	1	2
NAPLES PD	2	4	1	7	0	0	0	0
UINTAH COUNTY TOTAL	41	229	28	298	2	0	2	4
SARATOGA SPRINGS PD	15	81	25	121	0	0	0	4
PLEASANT GROVE PD	14	87	35	136	1	0	1	1
PROVO PD	100	405	104	609	2	1	3	38
SPANISH FORK PD	3	43	15	61	0	0	0	1
BRIGHAM YOUNG UNIVERSITY PD	3	4	14	21	0	0	0	0
LINDON PD	2	2	3	7	0	0	0	1
UTAH COUNTY SHERIFF	17	102	46	165	1	0	1	4
UTAH COUNTY TOTAL	154	724	242	1,121	4	1	5	49
WASATCH COUNTY SHERIFF	7	44	0	51	0	0	0	2
WASATCH COUNTY TOTAL	7	44	0	51	0	0	0	2
ST. GEORGE PD	84	456	100	640	3	0	3	28
HURRICANE PD	13	111	51	175	0	0	0	3
LA VERKIN PD	3	22	11	36	0	0	0	1

Crime in Utan 2018 Crimes Against Persons NIBRS Crimes Against Persons Table One								
Agency Name	Aggravated Assault	Simple Assault	Intimidation	Assault Offenses Total	Murder & Nonnegligent Manslaughter	Negligent Manslaughter	Homicide Offenses Total*	Kidnapping/Abduction
SPRINGDALE PD	1	4	6	11	0	0	0	1
WASHINGTON CITY PD	16	80	67	163	0	0	0	2
SANTA CLARA/IVINS PUBLIC SAFETY	8	36	20	64	0	0	0	2
WASHINGTON COUNTY SHERIFF	21	84	27	132	0	0	0	4
DIXIE STATE UNIVERSITY PD	1	1	5	7	0	0	0	0
WASHINGTON COUNTY TOTAL	147	794	287	1,228	3	0	3	41
WAYNE COUNTY SHERIFF WAYNE COUNTY TOTAL	2	4	2 2	8	0	0	0	1
PLEASANT VIEW PD	5	32	2	39	0	0	0	0
WEBER COUNTY SHERIFF	23	193	6	222	0	0	0	6
OGDEN PD	206	1,318	24	1,548	5	0	5	115
ROY PD	20	287	5	312	0	0	0	13
SOUTH OGDEN PD	7	72	3	82	1	0	1	5
NORTH OGDEN PD	2	59	0	61	1	0	1	7
HARRISVILLE PD	1	40	0	41	0	0	0	5
WEBER MORGAN NARCOTICS STRIKE FORCE	6	4	0	10	0	0	0	0
RIVERDALE PD	15	69	1	85	0	0	0	4
WEBER COUNTY TOTAL	285	2,074	41	2,400	7	0	7	155
Total	3,071	14,413	3,819	21,308	54	5	59	718

^{*}Homicide Offenses Total includes Negligent Manslaughter and cannot be directly compared to other Homicide data within this report.

Since only 75 of the reporting agencies submit NIBRS data, NIBRS statistics reflect only crimes reported by those jurisdictions. They do not reflect statewide data. Criminal incidents reported by the Utah Division of Wildlife Resources, Utah Highway Patrol, Utah State Parks and Recreation, and the Utah Transit Authority PD may have occurred anywhere in the state where the agencies have jurisdiction. For a list of all agencies that submit NIBRS data, see page 16.

NIBRS Crimes Against Persons Table Two										
Agency Name	Sexual Assault with an Object	Forcible Fondling	Forcible Rape	Forcible Sodomy	Sex Offenses Total	Incest	Statutory Rape	Sex Offenses Non-Forcible Total		Crimes Against Persons Total
LOGAN PD	0	77	30	8	115	0	1	1		410
UTAH STATE UNIVERSITY PD	0	4	0	0	4	0	0	0		10
CACHE-RICH DRUG TASK		0	0		0			0		0
FORCE	0	0	0	0	110	0	0	0		0
CACHE COUNTY TOTAL	0	81	30	8	119	0	1	1		420
CARBON COUNTY SHERIFF	1	9	2	1	13	0	3	3		63
PRICE PD	1	4	2	2	9	0	0	0		120
HELPER PD	0	1	0	0	1	0	0	0		16
CARBON COUNTY TOTAL	2	14	4	3	23	0	3	3		199
	_		_			J	J			277
DAGGETT COUNTY										
SHERIFF	0	0	0	0	0	0	0	0		0
DAGGETT COUNTY TOTAL	0	0	0	0	0	0	0	0		0
CLEARFIELD PD	0	66	15	0	81	0	0	0		340
SYRACUSE PD	1	22	7	7	37	0	1	1		134
CLINTON PD	0	34	2	0	36	0	0	0		132
WOODS CROSS PD	0	6	1	0	7	1	0	1		85
WEST BOUNTIFUL PD	0	0	5	7	12	0	0	0		64
SUNSET PD	0	5	3	0	8	0	0	0		65
NORTH SALT LAKE PD	0	14	4	2	20	0	1	1		160
KAYSVILLE PD	0	26	9	3	38	0	1	1		114
DAVIS COUNTY TASK	0	0	0	0	0		0	0		0
FORCE	0	0	0	0	0	0	0	0		0
CENTERVILLE PD	1	0	4	16	21	0	2	2		87
LAYTON PD	7	60	43	9	119	3	6	9		886
DAVIS COUNTY SHERIFF	0	14	6	3	23	0	3	3		173
FARMINGTON PD	0	12	6	0	18	0	5	5		114
BOUNTIFUL PD	4	14	18	7	43	0	4	4		232
DAVIS COUNYT TOTAL	13	273	123	54	463	4	23	27		2,586
ROOSEVELT PD	0	0	7	14	21	0	4	4		201
DUCHESNE COUNTY		20	10	2	11	0	r	F		1.61
SHERIFF	0	29	10	2	41	0	5	5		161

NIBRS Cr	imes A	gainst l	Persons						Ü	136 1 6130113
Agency Name	Sexual Assault with an Object	Forcible Fondling	Forcible Rape	Forcible Sodomy	Sex Offenses Total	Incest	Statutory Rape	Sex Offenses Non-Forcible Total		Crimes Against Persons Total
DUCHESNE COUNTY TOTAL	0	29	17	16	62	0	9	9		362
						1				
MOAB PD	1	0	6	2	9	0	0	0		126
GRAND COUNTY TOTAL	1	0	6	2	9	0	0	0		126
SOUTHERN UTAH UNIVERSITY PD IRON COUNTY TOTAL	0	3	0	0	3	0	0	0		4
KANAD DD		0	0	1	1	0		0		15
KANAB PD	0	0	0	1	1	0	0	0		15
KANE COUNTY SHERIFF	0	9	0	0	9	0	1 1	1		32
KANE COUNTY TOTAL	0	9	0	I	10	U	1	1		47
MILLARD COUNTY SHERIFF MILLARD COUNTY TOTAL	1	15 15	7	1	24 24	0	2 2	2 2		154 154
MORGAN COUNTY SHERIFF	0	0	1	0	1	0	0	0		12
MORGAN COUNTY TOTAL	0	0	1	0	1	0	0	0		12
UTAH TRANSIT AUTHORITY POLICE DEPARTMENT UTAH DIVISION OF	0	3	0	0	3	0	0	0		152
WILDLIFE RESOURCES	0	0	0	0	0	0	0	0		2
UTAH STATE PARKS AND RECREATION	0	0	1	0	1	0	0	0		18
UTAH HIGHWAY PATROL	0	2	2	2	6	0	0	0		319
STATE AGENCY TOTAL	0	5	3	2	10	0	0	0		491
WEST VALLEY CITY PD SALT LAKE CITY PD	4 0	149 178	145 213	37 35	335 426	0	7 12	7 12		2,551 4,839
UNIFIED POLICE DEPT. OF GREATER SALT LAKE	0	301	142	14	457	1	9	10		2,788
MURRAY PD	3	35	35	16	89	0	0	0		692
BLUFFDALE PD	0	12	1	2	15	0	0	0		63
DRAPER PD	6	35	31	1	73	0	3	3		385

NIBRS Cr	imes A	gainst I	Persons							130 1 6130113
Agency Name	Sexual Assault with an Object	Forcible Fondling	Forcible Rape	Forcible Sodomy	Sex Offenses Total	Incest	Statutory Rape	Sex Offenses Non-Forcible Total		Crimes Against Persons Total
SOUTH JORDAN PD	1	56	14	2	73	0	0	0		584
SOUTH SALT LAKE PD	2	34	42	6	84	2	3	5		719
WEST JORDAN PD	2	97	30	7	136	1	0	1		1,247
SANDY PD	0	31	51	6	88	1	0	1		857
SALT LAKE COUNTY TOTAL	18	928	704	126	1,776	5	34	39		14,725
EPHRAIM PD	0	1	4	3	8	0	0	0		42
MT. PLEASANT PD	1	0	0	1	2	0	1	1		14
SANPETE COUNTY TOTAL	1	1	4	4	10	0	1	1		56
	_	_	•	-	10	J				
GRANTSVILLE PD	4	23	5	0	32	0	0	0		154
TOOELE COUNTY TOTAL	4	23	5	0	32	0	0	0		154
VERNAL PD	0	24	7	1	32	0	2	2		176
UINTAH COUNTY SHERIFF	0	33	8	0	41	0	5	5		201
NAPLES PD	0	1	0	0	1	0	0	0		8
UINTAH COUNTY TOTAL	0	58	15	1	74	0	7	7		385
GADATIO GA GDDINIGG DD		0.5			40		0	0		4.65
SARATOGA SPRINGS PD PLEASANT GROVE PD	6	25 25	5 7	6	42 33	0	2	0 2		167
PROVO PD	4	104	39	29	176	0	8	8		173 834
SPANISH FORK PD	0	12	4	1	170	0	0	0		79
SALEM PD	0	0	0	0	0	0	0	0		1
BRIGHAM YOUNG	U	Ü	0	0	- U	Ů	-	U		
UNIVERSITY PD	0	1	1	0	2	0	0	0		23
LINDON PD	0	5	1	0	6	0	0	0		14
UTAH COUNTY SHERIFF	1	45	18	0	64	0	2	2		236
UTAH COUNTY TOTAL	11	217	75	37	340	0	12	12		1,527
WASATCH COUNTY										
SHERIFF	0	4	3	0	7	0	5	5		65
WASATCH COUNTY TOTAL	0	4	3	0	7	0	5	5		65
CT CEODCE DD	1	73	32	10	116	0	10	10		797
ST. GEORGE PD HURRICANE PD	0	18	8	10	27	0	3	10		208
LA VERKIN PD	1	10	5	0	7	0	1	1		45
SPRINGDALE PD	0	2	0	0	2	0	0	0		14
or mindphill i b	U	4		U	4	U	U	U		17

NIBRS Cr	imes A	gainst l	Persons			Juli 2	1010	crimics P	Sui	nst Persons
Agency Name	Sexual Assault with an Object	Forcible Fondling	Forcible Rape	Forcible Sodomy	Sex Offenses Total	Incest	Statutory Rape	Sex Offenses Non-Forcible Total		Crimes Against Persons Total
WASHINGTON CITY PD	1	26	8	2	37	0	5	5		207
SANTA CLARA/IVINS PUBLIC SAFETY	0	7	0	0	7	0	2	2		75
WASHINGTON COUNTY SHERIFF	1	15	7	0	23	0	0	0		159
DIXIE STATE UNIVERSITY PD	0	0	1	0	1	0	1	1		9
WASHINGTON COUNTY TOTAL	4	142	61	13	220	0	22	22		1,514
WAYNE COUNTY SHERIFF	0	1	0	0	1	0	0	0		10
WAYNE COUNTY TOTAL	0	1	0	0	1	0	0	0		10
		ı	1			1				
PLEASANT VIEW PD	0	5	3	0	8	0	2	2		49
WEBER COUNTY SHERIFF	1	40	16	3	60	1	5	6		294
OGDEN PD	2	101	61	14	178	2	6	8		1,854
ROY PD	1	53	16	3	73	1	0	1		399
SOUTH OGDEN PD	0	19	9	3	31	1	2	3		122
NORTH OGDEN PD	0	13	3	0	16	1	1	2		87
HARRISVILLE PD	1	3	4	0	8	0	0	0		54
WEBER MORGAN	_	0	0	_	0	_	0	0		10
NARCOTICS STRIKE FORCE RIVERDALE PD	0	0 15	0	0	0 16	0	2	0 2		10 107
WEBER COUNTY TOTAL	5	249	113	23	390	6	18	24		2,976
WEDER GOOM I TOTAL	J	247	113	23	370	U	10	24		2,770
TOTAL	115	4,104	2,342	582	7,143	30	276	306		29,534

Since only 75 of the reporting agencies submit NIBRS data, NIBRS statistics reflect only crimes reported by those jurisdictions. They do not reflect statewide data. Criminal incidents reported by the Utah Division of Wildlife Resources, Utah Highway Patrol, Utah State Parks and Recreation, and the Utah Transit Authority PD may have occurred anywhere in the state where the agencies have jurisdiction. For a list of all agencies that submit NIBRS data, see page 16.

Crimes Against Property

		N	IBRS Cr	imes Ag	ainst Pro	perty	Table	e One					
									Fı	raud Of	fense	S	
Agency Name	Arson	Bribery	Burglary/Breaking & Entering	Counterfeiting/Forgery	Destruction/Damage/Vandalism of Property	Embezzlement	Extortion/Blackmail	False Pretenses/Swindle/Confidence Game	Credit Card/Automatic Teller Machine Fraud	Impersonation	Welfare Fraud	Wire Fraud	Fraud Offenses
LOGAN PD	4	0	127	15	370	0	2	157	7	0	0	2	166
UTAH STATE UNIVERSITY PD	0	0	8	1	13	0	0	4	0	0	0	0	4
CACHE-RICH DRUG TASK													
FORCE	0	0	0	0	0	0	0	0	0	0	0	0	0
CACHE COUNTY TOTAL	4	0	135	16	383	0	2	161	7	0	0	2	170
CARBON COUNTY SHERIFF PRICE PD HELPER PD	0 0	0 0	30 60 12	2 13 1	42 134 12	0 0	0 0 1	11 21 3	5 17 4	0 1 0	0 0	6 0 0	22 39 7
CARBON COUNTY TOTAL	0	0	102	16	188	0	1	35	26	1	0	6	68
DAGGETT COUNTY SHERIFF DAGGETT COUNTY TOTAL	0	0	1 1	0	5 5	0	0	1 1	0	0	0	0	1
CLEARFIELD PD	2	0	71	7	267	6	0	71	1	1	0	0	73
SYRACUSE PD	0	0	38	9	84	1	8	26	68	12	0	0	106
CLINTON PD	0	0	17	5	45	0	0	0	91	2	0	0	93
WOODS CROSS PD	3	0	27	12	62	0	0	1	30	7	0	1	39
WEST BOUNTIFUL PD	0	0	10	3	47	0	0	11	25	0	0	0	36
SUNSET PD	1	0	14	0	24	0	0	1	7	16	0	0	24
NORTH SALT LAKE PD	1	0	51	6	166	0	1	0	99	6	0	0	105
KAYSVILLE PD DAVIS COUNTY TASK	2	0	36	10	121	0	0	0	25	3	0	0	28
FORCE	0	0	0	3	0	0	0	3	0	0	0	0	3
CENTERVILLE PD	0	0	39	19	93	0	1	44	62	23	0	0	129
LAYTON PD	5	1	191	101	666	11	8	97	172	77	0	16	362

		N	IBRS Cri	imes Ag	ainst Pro				3 Crime	es Agains	St PIO	perty	
						porcy	rabi		Fı	raud Of	fense	S	
Agency Name	Arson	Bribery	Burglary/Breaking & Entering	Counterfeiting/Forgery	Destruction/Damage/Vandalism of Property	Embezzlement	Extortion/Blackmail	False Pretenses/Swindle/Confidence Game	Credit Card/Automatic Teller Machine Fraud	Impersonation	Welfare Fraud	Wire Fraud	Fraud Offenses
DAVIS COUNTY SHERIFF	0	0	19	8	107	0	3	31	35	51	0	0	117
FARMINGTON PD BOUNTIFUL PD	4	0	39	32 34	102 218	0	<u>0</u> 5	51 60	67 64	45 31	0	0	163
DAVIS COUNTY TOTAL	1 19	0	86 638	249	2,002	18	26	396	746	274	0	6 23	161 1,439
DAVIS COUNTY TOTAL	17	1	030	247	2,002	10	20	370	740	2/4	U	43	1,437
ROOSEVELT PD DUCHESNE COUNTY	0	0	28	22	73	0	1	33	6	4	0	0	43
SHERIFF	3	0	58	9	86	0	5	15	6	3	0	2	26
DUCHESNE COUNTY TOTAL	3	0	86	31	159	0	6	48	12	7	0	2	69
MOAB PD	2	0	15	6	54	0	0	5	10	3	0	0	18
GRAND COUNTY TOTAL	2	0	15	6	54	0	0	5	10	3	0	0	18
SOUTHERN UTAH UNIVERSITY PD IRON COUNTY TOTAL	0 0	0	3	0	12	0 0	0	0	0	0	0	0	0 0
KANAB PD	0	0	5	0	1	0	0	5	0	0	0	0	5
KANE COUNTY SHERIFF	0	0	4	1	6	0	0	1	0	0	0	0	1
KANE COUNTY TOTAL	0	0	9	1	7	0	0	6	0	0	0	0	6
MILLARD COUNTY SHERIFF MILLARD COUNTY TOTAL	3	0	36 36	2 2	32 32	3	0	0	11 11	0	0	1	12 12
MORGAN COUNTY													
SHERIFF	0	0	13	3	25	0	0	2	3	2	0	0	7
MORGAN COUNTY TOTAL	0	0	13	3	25	0	0	2	3	2	0	0	7
UTAH TRANSIT AUTHORITY POLICE DEPARTMENT	2	0	1	3	418	0	0	16	32	2	0	0	50

		N	IBRS Cr	imes Ag	gainst Pro			itan 2018 e One	S CHILLE	es Agains	t PIO	Jerty	
									Fi	raud Of	fense	S	
Agency Name	Arson	Bribery	Burglary/Breaking & Entering	Counterfeiting/Forgery	Destruction/Damage/Vandalism of Property	Embezzlement	Extortion/Blackmail	False Pretenses/Swindle/Confidence Game	Credit Card/Automatic Teller Machine Fraud	Impersonation	Welfare Fraud	Wire Fraud	Fraud Offenses
UTAH DIVISION OF WILDLIFE RESOURCES	0	0	0	0	20	0	0	0	0	0	0	0	0
UTAH STATE PARKS AND RECREATION	2	0	3	0	24	0	0	1	1	0	0	0	2
UTAH HIGHWAY PATROL	2	0	8	19	58	0	0	14	22	39	0	0	75
STATE AGENCY TOTAL	6	0	12	22	520	0	0	31	55	41	0	0	127
WEST VALLEY CITY PD	15	1	754	340	1,367	22	9	425	422	125	0	13	985
SALT LAKE CITY PD	32	1	1,569	559	3,118	19	32	290	1,174	407	0	65	1,936
UNIFIED POLICE DEPT. OF GREATER SALT LAKE	14	0	1,187	321	2,417	8	11	877	786	156	0	68	1,887
MURRAY PD	4	1	417	134	1,003	3	8	129	303	153	1	36	622
BLUFFDALE PD	0	0	51	3	79	0	0	5	3	0	0	0	8
DRAPER PD	4	0	116	69	270	1	2	53	127	67	0	0	247
SOUTH JORDAN PD	3	0	160	60	301	6	4	75	147	79	0	20	321
SOUTH SALT LAKE PD	2	0	225	44	761	2	2	67	131	29	0	10	237
WEST JORDAN PD	3	0	350	166	1,324	7	20	163	203	199	0	53	618
SANDY PD	5	0	408	121	636	28	6	153	320	130	0	29	632
SALT LAKE COUNTY TOTAL	82	3	5,237	1,817	11,276	96	94	2,237	3,616	1,345	1	294	7,493
EDIDAIN DD	0	0		0	4.4	0	0	10	2	0	0	4	17
EPHRAIM PD MT. PLEASANT PD	0	0	6	3	44 11	0	0	10 5	3	0	0	4	17 9
SANPETE COUNTY TOTAL	0	0	10	3	55	0	0	15	3	0	0	8	26
OTHER DESCRIPTIONS	- 0	U	10		- 55	0	0	13			U	- 0	20
GRANTSVILLE PD	4	0	35	6	99	0	3	11	17	4	0	2	34
TOOELE COUNTY TOTAL	4	0	35	6	99	0	3	11	17	4	0	2	34
VERNAL PD	0	0	29	5	99	0	0	21	19	6	0	0	46
UINTAH COUNTY SHERIFF	2	0	44	6	126	0	0	16	14	10	0	0	40
NAPLES PD	0	0	1	0	3	0	0	2	0	0	0	0	2
UINTAH COUNTY TOTAL	2	0	74	11	228	0	0	39	33	16	0	0	88

SARATOGA SPRINGS PD			N	IBRS Cr	imes Ag	ainst Pro				3 Crime	s Agains	t PIO	Jerty	
SARATOGA SPRINGS PD				IDIO CI	ines rig	, allist i i	perty	Table	One	Fı	raud Of	fense	S	
SARATOGA SPRINGS PD						J			a)		aud on	lense		
PLEASANT GROVE PD	Agency Name	Arson	Bribery	Burglary/Breaking & Entering	Counterfeiting/Forgery	Destruction/Damage/Vandalism o Property	Embezzlement	Extortion/Blackmail	False Pretenses/Swindle/Confidence Game	Credit Card/Automatic Teller Machin Fraud	Impersonation	Welfare Fraud	Wire Fraud	Fraud Offenses
PLEASANT GROVE PD														
PROVO PD														
SPANISH FORK PD														
SALEM PD														
BRIGHAM YOUNG UNIVERSITY PD														
UNIVERSITY PD		0	0	0	0	Ü	0	0	0	0	U	0	0	0
LINDON PD		0	0	0	1	22	0	0	0	0	0	0	٥	O
UTAH COUNTY SHERIFF 0														
UTAH COUNTY TOTAL 3														
WASATCH COUNTY SHERIFF 0 0 13 1 56 0 0 0 0 2 0 0 2 WASATCH COUNTY TOTAL 0 0 13 1 56 0 0 0 0 2 0 0 2 ST. GEORGE PD 7 0 230 110 766 4 1 101 118 37 1 24 281 HURRICANE PD 0 0 60 12 104 2 0 21 27 6 0 5 59 LA VERKIN PD 0 0 12 0 28 0 0 6 1 4 0 0 11 SPRINGDALE PD 0 0 4 0 15 0 0 3 1 0 0 4 WASHINGTON CITY PD 0 0 29 6 73 1 0 24 9 3														
SHERIFF		J	U	000	100	1,001		10	017	<i>3 1</i>	- 55	U	Ū	0,7,7
WASATCH COUNTY	WASATCH COUNTY													
TOTAL 0 0 13 1 56 0 0 0 0 0 2 0 0 0 2 2 0 0 2 2	SHERIFF	0	0	13	1	56	0	0	0	0	2	0	0	2
ST. GEORGE PD 7 0 230 110 766 4 1 101 118 37 1 24 281 HURRICANE PD 0 0 60 12 104 2 0 21 27 6 0 5 59 LA VERKIN PD 0 0 12 0 28 0 0 6 1 4 0 0 11 SPRINGDALE PD 0 0 0 4 0 15 0 0 3 1 0 0 0 0 4 WASHINGTON CITY PD 0 0 51 15 101 1 0 48 72 11 0 6 137 SANTA CLARA/IVINS PUBLIC SAFETY 0 0 29 6 73 1 0 24 9 3 0 1 37 WASHINGTON COUNTY SHERIFF 1 0 31 4 80 0 0 7 6 6 0 2 21 DIXIE STATE UNIVERSITY PD 0 0 3 1 4 0 0 0 0 0 0 0 0 0 0 0 0 0 0 0 0 0 0														
HURRICANE PD 0 0 60 12 104 2 0 21 27 6 0 5 59 LA VERKIN PD 0 0 12 0 28 0 0 6 1 4 0 0 11 SPRINGDALE PD 0 0 4 0 15 0 0 3 1 0 0 0 4 WASHINGTON CITY PD 0 0 51 15 101 1 0 48 72 11 0 6 137 SANTA CLARA/IVINS PUBLIC SAFETY 0 0 29 6 73 1 0 24 9 3 0 1 37 WASHINGTON COUNTY 1 0 31 4 80 0 0 7 6 6 0 2 21 DIXIE STATE UNIVERSITY PD 0 0 3 1 4 0 0 0	TOTAL	0	0	13	1	56	0	0	0	0	2	0	0	2
HURRICANE PD 0 0 60 12 104 2 0 21 27 6 0 5 59 LA VERKIN PD 0 0 12 0 28 0 0 6 1 4 0 0 11 SPRINGDALE PD 0 0 4 0 15 0 0 3 1 0 0 0 4 WASHINGTON CITY PD 0 0 51 15 101 1 0 48 72 11 0 6 137 SANTA CLARA/IVINS PUBLIC SAFETY 0 0 29 6 73 1 0 24 9 3 0 1 37 WASHINGTON COUNTY 1 0 31 4 80 0 0 7 6 6 0 2 21 DIXIE STATE UNIVERSITY PD 0 0 3 1 4 0 0 0											_			
LA VERKIN PD														
SPRINGDALE PD 0 0 4 0 15 0 0 3 1 0 0 0 4 WASHINGTON CITY PD 0 0 51 15 101 1 0 48 72 11 0 6 137 SANTA CLARA/IVINS PUBLIC SAFETY 0 0 29 6 73 1 0 24 9 3 0 1 37 WASHINGTON COUNTY PD 1 0 31 4 80 0 0 7 6 6 0 2 21 DIXIE STATE UNIVERSITY PD 0 0 3 1 4 0 <td></td>														
WASHINGTON CITY PD 0 0 51 15 101 1 0 48 72 11 0 6 137 SANTA CLARA/IVINS PUBLIC SAFETY 0 0 29 6 73 1 0 24 9 3 0 1 37 WASHINGTON COUNTY SHERIFF 1 0 31 4 80 0 0 7 6 6 0 2 21 DIXIE STATE UNIVERSITY PD 0 0 3 1 4 0								_						
SANTA CLARA/IVINS PUBLIC SAFETY 0 0 29 6 73 1 0 24 9 3 0 1 37 WASHINGTON COUNTY SHERIFF 1 0 31 4 80 0 0 7 6 6 0 2 21 DIXIE STATE UNIVERSITY PD 0 0 3 1 4 0														
PUBLIC SAFETY 0 0 29 6 73 1 0 24 9 3 0 1 37 WASHINGTON COUNTY SHERIFF 1 0 31 4 80 0 0 7 6 6 0 2 21 DIXIE STATE UNIVERSITY PD 0 0 3 1 4 0 <td< td=""><td></td><td>U</td><td>U</td><td>51</td><td>15</td><td>101</td><td>1</td><td>U</td><td>48</td><td>12</td><td>11</td><td>U</td><td>6</td><td>137</td></td<>		U	U	51	15	101	1	U	48	12	11	U	6	137
WASHINGTON COUNTY SHERIFF 1 0 31 4 80 0 0 7 6 6 0 2 21 DIXIE STATE UNIVERSITY PD 0 0 3 1 4 0		0	0	29	6	73	1	0	24	9	3	0	1	37
SHERIFF 1 0 31 4 80 0 0 7 6 6 0 2 21 DIXIE STATE UNIVERSITY PD 0 0 3 1 4 0		U	0	2,	0	7.5		U	21	,	3	0		37
DIXIE STATE UNIVERSITY PD 0 0 3 1 4 0 <td></td> <td>1</td> <td>0</td> <td>31</td> <td>4</td> <td>80</td> <td>0</td> <td>0</td> <td>7</td> <td>6</td> <td>6</td> <td>0</td> <td>2</td> <td>21</td>		1	0	31	4	80	0	0	7	6	6	0	2	21
WASHINGTON COUNTY TOTAL 8 0 420 148 1,171 8 1 210 234 67 1 38 550 WAYNE COUNTY SHERIFF 0 0 0 0 2 0 0 1 0 0 0 0 1														
TOTAL 8 0 420 148 1,171 8 1 210 234 67 1 38 550 WAYNE COUNTY SHERIFF 0 0 0 0 2 0 0 1 0 0 0 0 1		0	0	3	1	4	0	0	0	0	0	0	0	0
WAYNE COUNTY SHERIFF 0 0 0 2 0 0 1 0 0 0 0														
	TOTAL	8	0	420	148	1,171	8	1	210	234	67	1	38	550
	TATALAND COLLABOR CARBAN						2				^	^		
WAYNE COUNTY TOTAL 0 0 0 2 0 0 1 0 0 0 1														
	WAYNE COUNTY TOTAL	0	U	0	0	2	0	0	1	0	0	U	0	1

		N	IBRS Cr	imes Ag	ainst Pro			itan 2018 e One	o Cilille	3 Agains	110	Jerty	
						porty	I GIDI		Fi	raud Of	fense	S	
Agency Name	Arson	Bribery	Burglary/Breaking & Entering	Counterfeiting/Forgery	Destruction/Damage/Vandalism of Property	Embezzlement	Extortion/Blackmail	False Pretenses/Swindle/Confidence Game	Credit Card/Automatic Teller Machine Fraud	Impersonation	Welfare Fraud	Wire Fraud	Fraud Offenses
PLEASANT VIEW PD	1	0	21	2	39	0	0	10	6	1	0	1	18
WEBER COUNTY SHERIFF	4	0	157	25	375	1	5	66	63	40	0	12	181
OGDEN PD	10	0	424	110	1,529	3	9	201	204	80	0	22	507
ROY PD	0	0	92	21	238	1	3	44	56	36	0	18	154
SOUTH OGDEN PD	2	0	42	29	104	2	0	23	28	8	0	8	67
NORTH OGDEN PD	0	0	34	3	89	1	0	20	13	4	0	3	40
HARRISVILLE PD	2	0	20	19	62	0	0	4	38	3	0	6	51
WEBER MORGAN NARCOTICS STRIKE FORCE	0	0	0	10	1	0	0	6	1	1	0	0	8
RIVERDALE PD	0	0	38	23	95	0	2	14	71	18	0	4	107
WEBER COUNTY TOTAL	19	0	828	242	2,532	8	19	388	480	191	0	74	1,133
TOTAL	155	4	8,035	2,710	20,170	135	162	4,133	5,350	2,008	2	450	11,943

Since only 75 of the reporting agencies submit NIBRS data, NIBRS statistics reflect only crimes reported by those jurisdictions. They do not reflect statewide data. Criminal incidents reported by the Utah Division of Wildlife Resources, Utah Highway Patrol, Utah State Parks and Recreation, and the Utah Transit Authority PD may have occurred anywhere in the state where the agencies have jurisdiction. For a list of all agencies that submit NIBRS data, see page 16.

				NIBR	S Crim	ies Again:	st Prope	rty Table	Two				
				Larce		heft Offen	ises						
Agency Name	Pocket-picking	Purse-snatching	Shoplifting	Theft From Building	Theft From Coin-Operated Machine or Device	Theft From Motor Vehicle	Theft of Motor Vehicle Parts or Accessories	All Other Larceny	Larceny/Theft Offenses	Motor Vehicle Theft	Robbery	Stolen Property Offenses	Crimes Against Property Total
LOGAN PD	0	0	168	1	0	74	2	581	826	34	3	1	1,548
UTAH STATE UNIVERSITY PD CACHE-RICH DRUG TASK	0	0	1	0	0	5	0	32	38	0	1	0	65
FORCE	0	0	0	0	0	0	0	3	3	0	0	0	3
CACHE COUNTY TOTAL	0	0	169	1	0	79	2	616	867	34	4	1	1,616
CARBON COUNTY SHERIFF PRICE PD	0	0 4	2 241	16 21	1 0	8 18	2	50 168	79 453	4	1 3	0	180 712
HELPER PD	0	0	8	4	0	5	0	16	33	2	0	0	68
CARBON COUNTY TOTAL	0	4	251	41	1	31	3	234	565	15	4	1	960
DAGGETT COUNTY SHERIFF	0	0	0	0	0	0	0	2	2	0	0	0	9
DAGGETT COUNTY TOTAL	0	0	0	0	0	0	0	2	2	0	0	0	9
CLEARFIELD PD SYRACUSE PD	0	0	49 15	146 1	0	83 74	5	66 99	349 192	55 18	8	2	840 464
CLINTON PD	0	0	97	0	0	62	0	110	269	18	2	2	450
WOODS CROSS PD WEST BOUNTIFUL	0	0	4	0	0	29	0	109	142	21	7	4	317
PD	0	0	32	0	0	17	0	73	122	15	1	1	235
SUNSET PD NORTH SALT LAKE PD	0	0	3	0	0	135	4	25 226	65 368	5 45	7	10	133 760

				MADD	20:		. D	Crime in U	Jtan 2018	Crime	s Agains	t Proper	ty
								rty Table	Two				
				Larce		heft Offen	ses						
Agency Name	Pocket-picking	Purse-snatching	Shoplifting	Theft From Building	Theft From Coin-Operated Machine or Device	Theft From Motor Vehicle	Theft of Motor Vehicle Parts or Accessories	All Other Larceny	Larceny/Theft Offenses	Motor Vehicle Theft	Robbery	Stolen Property Offenses	Crimes Against Property Total
KAYSVILLE PD	0	0	28	0	0	58	1	114	201	15	2	2	417
DAVIS	U	U	28	U	0	58	1	114	201	15	2	7	417
COUNTY TASK FORCE	0	0	0	0	0	0	0	0	0	0	0	0	6
CENTERVILLE													
PD	0	0	126	0	0	97	0	118	341	19	1	5	647
LAYTON PD	2	0	413	238	7	307	48	242	1,257	72	17	18	2,709
DAVIS COUNTY SHERIFF	0	0	21	1	0	68	7	70	167	12	2	9	444
FARMINGTON PD	0	0	75	4	2	64	0	168	313	16	1	29	699
BOUNTIFUL	0	0	7.5	1		01	0	100	313	10	1	27	000
PD	0	0	50	59	0	224	6	281	620	45	7	19	1,196
DAVIS COUNTY	2	0	025	440	0	1.246	7.4	1 701	4.406	255		107	0.047
TOTAL	2	0	925	449	9	1,246	74	1,701	4,406	355	57	107	9,317
ROOSEVELT													
PD	0	0	12	0	0	2	0	152	166	13	2	6	354
DUCHESNE COUNTY	0	0	4	0	0	4.4	4	1.50	404	,	0	0	440
SHERIFF DUCHESNE	0	0	1	0	0	11	1	178	191	26	0	9	413
COUNTY TOTAL	0	0	13	0	0	13	1	330	357	39	2	15	767
MOAB PD	0	0	6	0	0	8	0	132	146	14	2	2	259
GRAND													
COUNTY TOTAL	0	0	6	0	0	8	0	132	146	14	2	2	259
SOUTHERN													
UTAH													
UNIVERSITY													
PD	0	0	1	5	0	4	0	16	26	2	0	0	43
IRON COUNTY TOTAL	0	0	1	۲	0	4	0	1.0	26	2	0	0	43
TUTAL	0	0	1	5	0	4	0	16	26	2	0	0	43
KANAB PD	0	0	3	0	0	2	0	25	30	2	0	0	43

							_	Crime in l	Jtan 2018	Crime	s Agains	t Proper	ty
								rty Table	Two				
				Larce		heft Offen	ses						
Agency Name	Pocket-picking	Purse-snatching	Shoplifting	Theft From Building	Theft From Coin-Operated Machine or Device	Theft From Motor Vehicle	Theft of Motor Vehicle Parts or Accessories	All Other Larceny	Larceny/Theft Offenses	Motor Vehicle Theft	Robbery	Stolen Property Offenses	Crimes Against Property Total
KANE COUNTY SHERIFF	0	0	0	0	0	2	0	14	16	3	0	0	31
KANE COUNTY TOTAL	0	0	3	0	0	4	0	39	46	5	0	0	74
MILLARD COUNTY SHERIFF	0	0	17	3	3	21	2	97	143	22	1	2	256
MILLARD COUNTY TOTAL	0	0	17	3	3	21	2	97	143	22	1	2	256
			I	I .	·		I	I					
MORGAN COUNTY SHERIFF	0	1	3	1	0	5	2	9	21	2	0	1	72
MORGAN COUNTY TOTAL	0	1	3	1	0	5	2	9	21	2	0	1	72
					-								
UTAH TRANSIT AUTHORITY POLICE DEPARTMENT	3	5	2	8	0	61	7	1,469	1,555	50	11	9	2,099
UTAH DIVISION OF WILDLIFE RESOURCES	0	0	0	0	0	1	0	8	9	0	0	4	33
UTAH STATE PARKS AND RECREATION	0	0	0	0	0	2	0	17	19	2	0	4	56
UTAH HIGHWAY PATROL	0	0	13	11	1	19	5	114	163	12	2	101	440
STATE AGENCY TOTAL	3	5	15	19	1	83	12	1,608	1,746	64	13	118	2,628

				MIDD	C. C.				Jtah 2018	Crime	s Agains	t Proper	LY
								rty Table	1 W O				
				Larce		heft Offen	ses						
Agency Name	Pocket-picking	Purse-snatching	Shoplifting	Theft From Building	Theft From Coin-Operated Machine or Device	Theft From Motor Vehicle	Theft of Motor Vehicle Parts or Accessories	All Other Larceny	Larceny/Theft Offenses	Motor Vehicle Theft	Robbery	Stolen Property Offenses	Crimes Against Property Total
WEST VALLEY CITY PD	1	26	1,005	339	1	959	351	850	3,532	813	148	377	8,363
SALT LAKE CITY PD	34	76	2,581	1,252	28	2,844	635	2,322	9,772	1,483	415	316	19,252
UNIFIED POLICE DEPT. OF GREATER SALT LAKE	28	25	1,578	525	11	2,479	432	1,761	6,839	1,274	149	228	14,335
MURRAY PD	1	24	321	12	4	875	81	1,041	2,359	408	41	82	5,082
BLUFFDALE PD	0	0	2	6	0	41	1	54	104	25	0	5	275
DRAPER PD	0	0	82	0	3	298	38	349	770	88	7	36	1,610
SOUTH JORDAN PD	0	12	404	37	0	396	28	313	1,190	134	16	17	2,212
SOUTH SALT LAKE PD WEST	1	17	262	8	10	378	19	609	1,304	315	57	38	2,987
JORDAN PD	0	3	714	42	1	818	134	750	2,462	312	50	89	5,401
SANDY PD	0	0	505	121	3	722	128	501	1,980	275	22	105	4,218
SALT LAKE COUNTY TOTAL	65	183	7,454	2,342	61	9,810	1,847	8,550	30,312	5,127	905	1,293	63,735
	1												
EPHRAIM PD MT.	0	0	22	14	1	4	0	43	84	1	1	4	157
PLEASANT PD SANPETE	0	1	16	0	0	2	0	24	43	2	0	0	72
COUNTY TOTAL	0	1	38	14	1	6	0	67	127	3	1	4	229
GRANTSVILLE PD	0	0	16	1	0	30	0	121	168	13	2	6	370
TOOELE COUNTY													
TOTAL	0	0	16	1	0	30	0	121	168	13	2	6	370
VERNAL PD UINTAH	0	1	86	0	0	42	0	123	252	14	1	2	448
COUNTY SHERIFF	0	0	12	0	0	16	0	105	133	16	0	3	370

				NIRR	S Crin	nes Agains		rty Table	Jtah 2018 Two	Cilile	s Agailis	i FTOper	Ly
						heft Offen		-ty-Tubic					
Agency Name	Pocket-picking	Purse-snatching	Shoplifting	Theft From Building	Theft From Coin-Operated Machine or Device	or Vehicle	Theft of Motor Vehicle Parts or Accessories	All Other Larceny	Larceny/Theft Offenses	Motor Vehicle Theft	Robbery	Stolen Property Offenses	Crimes Against Property Total
NAPLES PD	0	0	2	0	0	0	0	5	7	2	0	0	15
UINTAH COUNTY TOTAL	0	1	100	0	0	58	0	233	392	32	1	5	833
SARATOGA							_						
SPRINGS PD	0	0	64	16	0	34	7	88	209	9	0	6	481
PLEASANT GROVE PD	0	2	28	7	0	161	9	149	356	29	0	5	753
PROVO PD	4	6	324	186	4	473	29	735	1,761	132	22	98	3,217
SPANISH													
FORK PD	0	0	57	1	0	64	7	168	297	29	2	2	595
SALEM PD BRIGHAM YOUNG UNIVERSITY PD	0	0	5	30	1	13	4	112	165	5	0	1	213
LINDON PD	0	0	62	5	0	21	1	44	133	5	2	0	214
UTAH COUNTY SHERIFF UTAH COUNTY TOTAL	0 4	1 9	26	249	0	97	3	198	329 3,250	27	2	14	749 6,222
TOTAL	T	<i>-</i>	300	4 T J	J	003	00	±,⊤,⊤	3,230	230	20	120	0,222
WASATCH COUNTY SHERIFF WASATCH COUNTY	0	2	4	8	0	12	3	23	52	7	0	0	131
TOTAL	0	2	4	8	0	12	3	23	52	7	0	0	131
ST. GEORGE PD HURRICANE	1	12	256	1	2	205	7	646	1,130	106	20	41	2,696
PD	0	1	56	3	1	37	1	129	228	23	0	24	512
LA VERKIN PD	0	0	5	0	0	9	0	29	43	8	0	1	103
SPRINGDALE PD	0	0	0	0	0	5	0	15	20	1	0	1	45
WASHINGTON CITY PD	0	0	246	2	0	37	0	134	419	17	2	14	757

Crime in Utah 2018 | Crimes Against Property

				MDD			. 5	Crime in U	Jtah 2018	Crime	s Agains	t Proper	ty
								rty Table	Two				
				Larce		heft Offen	ses						
Agency Name	Pocket-picking	Purse-snatching	Shoplifting	Theft From Building	Theft From Coin-Operated Machine or Device	Theft From Motor Vehicle	Theft of Motor Vehicle Parts or Accessories	All Other Larceny	Larceny/Theft Offenses	Motor Vehicle Theft	Robbery	Stolen Property Offenses	Crimes Against Property Total
SANTA CLARA/IVINS PUBLIC SAFETY WASHINGTON	0	0	7	1	0	25	0	65	98	8	0	7	259
COUNTY SHERIFF	0	0	1	1	0	19	0	61	82	16	1	11	247
DIXIE STATE UNIVERSITY PD	0	0	2	0	0	1	0	18	21	3	1	0	33
WASHINGTON COUNTY TOTAL	1	13	573	8	3	338	8	1,097	2,041	182	24	99	4,652
	1		,		1								
WAYNE COUNTY SHERIFF	0	0	1	0	0	0	0	5	6	0	0	0	9
WAYNE COUNTY TOTAL	0	0	1	0	0	0	0	5	6	0	0	0	9
PLEASANT VIEW PD	0	0	5	15	0	13	12	31	76	13	1	1	172
WEBER COUNTY SHERIFF	3	6	40	90	1	211	34	231	616	66	8	10	1,448
OGDEN PD	6	9	590	283	2	465	101	915	2,371	400	82	51	5,496
ROY PD	4	2	30	105	0	105	9	120	375	55	6	7	952
SOUTH OGDEN PD	1	0	29	39	0	111	10	40	230	23	3	10	512
NORTH OGDEN PD	1	0	20	3	0	73	2	78	177	25	1	2	372
HARRISVILLE PD	0	5	84	17	0	45	6	33	190	18	1	4	367
WEBER MORGAN NARCOTICS STRIKE			ر ا	_		•		ِ پ	2		2		
FORCE RIVERDALE	0	0	206	0	0	0	7	77	2	3	0	2	25
PD	2	8	296	42	0	50	7	77	482	16	6	3	772

Crime in Utah 2018 | Crimes Against Property

				NIBRS	S Crim	ies Agains	st Prope	rty Table	Two				
				Larce	ny/Tl	heft Offen	ises						
Agency Name	Pocket-picking	Purse-snatching	Shoplifting	Theft From Building	Theft From Coin-Operated Machine or Device	Theft From Motor Vehicle	Theft of Motor Vehicle Parts or Accessories	All Other Larceny	Larceny/Theft Offenses	Motor Vehicle Theft	Robbery	Stolen Property Offenses	Crimes Against Property Total
WEBER COUNTY TOTAL	17	30	1,095	594	3	1,073	181	1,526	4,519	619	108	89	10,116
		30	_,0 > 0	371		_,0.0	101	_,6_0	-,0 1	327	100		
TOTAL	92	249	11,250	3,735	87	13,684	2,195	17,900	49,192	6,771	1,152	1,869	102,298

Crimes Against Society and NIBRS Totals

		NI	BRS Crin	nes A	gain	st So	ciety						
	Drug/N	arcotic 0	ffenses		mbli ffens			P		tutio nses	n		
Agency Name	Drug Equipment Violations	Drug/Narcotic Violations	Drug/Narcotic Offenses Total	Betting/Wagering	Gambling Equipment Violations	Gambling Offenses Total	Pornography/Obscene Material	Prostitution	Assisting or Promoting Prostitution	Operating/Promoting/Assisting	Prostitution Offenses Total	Weapon Law Violations	Crimes Against Society Total
LOGAN PD	245	381	626	0	0	0	27	1	1	0	2	45	700
UTAH STATE UNIVERSITY PD CACHE-RICH DRUG	8	16	24	0	0	0	0	0	0	0	0	2	26
TASK FORCE	82	118	200	0	0	0	0	0	0	0	0	14	214
CACHE COUNTY TOTAL	335	515	850	0	0	0	27	1	1	0	2	61	940
CARBON COUNTY SHERIFF PRICE PD	82 176	74 173	156 349	0	0	0	8	1 0	0	0	1	7 11	172 371
HELPER PD CARBON COUNTY TOTAL	29	271	53 558	0	6	6	12	1	0	1	2	21	56 599
DAGGETT COUNTY SHERIFF	0	1	1	0	0	0	0	0	0	0	0	0	1
DAGGETT COUNTY TOTAL	0	1	1	0	0	0	0	0	0	0	0	0	1
CLEARFIELD PD	140	156	296	0	0	0	14	2	0	0	2	20	332
SYRACUSE PD	200	184	384	0	0	0	8	0	0	0	0	4	396
CLINTON PD	125	104	229	0	0	0	1	0	0	0	0	17	247
WOODS CROSS PD	58	58	116	0	0	0	3	0	0	0	0	2	121
WEST BOUNTIFUL PD	34	35	69	0	0	0	0	0	0	0	0	1	70
SUNSET PD	42	33	75	0	0	0	1	0	0	0	0	2	78
NORTH SALT LAKE PD	52	58	110	0	0	0	2	0	0	0	0	5	117
KAYSVILLE PD	106	115	221	0	0	0	12	0	0	0	0	5	238

NIBRS Crimes Against Society NIBRS Crimes Against Society													
	Drug/N	arcotic 0	ffenses		mbli ffens			P	rosti Offe	tutio nses	n		
Agency Name	Drug Equipment Violations	Drug/Narcotic Violations	Drug/Narcotic Offenses Total	Betting/Wagering	Gambling Equipment Violations	Gambling Offenses Total	Pornography/Obscene Material	Prostitution	Assisting or Promoting Prostitution	Operating/Promoting/Assisting	Prostitution Offenses Total	Weapon Law Violations	Crimes Against Society Total
DAVIS COUNTY TASK FORCE	36	95	131	0	0	0	0	0	0	0	0	14	145
CENTERVILLE PD	82	78	160	0	0	0	0	0	0	0	0	0	160
LAYTON PD	435	389	824	0	0	0	36	6	0	0	6	60	926
DAVIS COUNTY	433	309	024	U	U	U	30	0	U	U	0	00	920
SHERIFF	315	347	662	0	0	0	4	0	0	0	0	24	690
FARMINGTON PD	90	96	186	0	0	0	4	0	0	0	0	19	209
BOUNTIFUL PD	146	151	297	0	0	0	5	1	0	0	1	18	321
DAVIS COUNTY TOTAL	1,861	1,899	3,760	0	0	0	90	9	0	0	9	191	4,050
ROOSEVELT PD	93	100	193	0	0	0	0	0	0	0	0	2	195
DUCHESNE COUNTY SHERIFF	106	121	227	0	0	0	5	0	0	0	0	24	256
DUCHESNE COUNTY TOTAL	199	221	420	0	0	0	5	0	0	0	0	26	451
MOAB PD	67	68	135	0	0	0	0	0	0	0	0	3	138
GRAND COUNTY TOTAL	67	68	135	0	0	0	0	0	0	0	0	3	138
SOUTHERN UTAH UNIVERSITY PD	0	6	6	0	0	0	0	0	0	0	0	0	6
IRON COUNTY TOTAL	0	6	6	0	0	0	0	0	0	0	0	0	6
	. 1	1											
KANAB PD	14	11	25	0	0	0	1	0	0	0	0	1	27
KANE COUNTY SHERIFF	15	14	29	0	0	0	0	0	0	0	0	2	31
KANE COUNTY TOTAL	29	25	54	0	0	0	1	0	0	0	0	3	58
			3.1	- 3	- 3	3	-		3	-5			30
MILLARD COUNTY SHERIFF	116	115	231	0	0	0	2	0	0	0	0	12	245

		NI	BRS Crin					- 0-				DNS TOTA	
	Drug/N	arcotic O	ffenses		mbli ffens			P	rosti Offe		n		
Agency Name	Drug Equipment Violations	Drug/Narcotic Violations	Drug/Narcotic Offenses Total	Betting/Wagering	Gambling Equipment Violations	Gambling Offenses Total	Pornography/Obscene Material	Prostitution	Assisting or Promoting Prostitution	Operating/Promoting/Assisting	Prostitution Offenses Total	Weapon Law Violations	Crimes Against Society Total
MILLARD COUNTY TOTAL	116	115	231	0	0	0	2	0	0	0	0	12	245
TOTAL	110	113	231	U	U	U		U	U	U	U	14	243
MORGAN COUNTY SHERIFF	5	7	12	0	0	0	1	0	0	0	0	4	17
MORGAN COUNTY TOTAL	5	7	12	0	0	0	1	0	0	0	0	4	17
TOTAL	3	,	12	U	U	U	1	U	U	U	U	T	17
UTAH TRANSIT AUTHORITY POLICE DEPARTMENT UTAH DIVISION OF	339	251	590	0	0	0	1	0	0	0	0	12	603
WILDLIFE RESOURCES	20	19	39	0	0	0	0	0	0	0	0	47	86
UTAH STATE PARKS AND RECREATION	132	156	288	0	0	0	1	0	0	0	0	4	293
UTAH HIGHWAY PATROL	4,196	4,033	8,229	0	0	0	0	0	0	0	0	233	0 162
STATE AGENCY	4,170	4,033	0,449	U	U	U	U	U	U	U	U	233	8,462
TOTAL	4,687	4,459	9,146	0	0	0	2	0	0	0	0	296	9,444
WEST VALLEY CITY PD	1,627	1,277	2,904	0	0	0	48	2	0	1	3	275	3,230
SALT LAKE CITY PD	2,177	2,147	4,324	0	10	10	23	421	6	0	427	380	5,164
UNIFIED POLICE DEPT. OF GREATER SALT LAKE	788	1,381	2,169	0	0	0	6	20	17	0	37	215	2,427
MURRAY PD	394	336	730	0	0	0	16	0	0	0	0	82	828
BLUFFDALE PD	72	70	142	0	0	0	0	0	0	0	0	3	145
DRAPER PD	256	227	483	0	0	0	11	0	1	0	1	36	531
SOUTH JORDAN PD	347	321	668	0	0	0	8	1	0	0	1	39	716
SOUTH SALT LAKE PD	516	411	927	0	0	0	4	4	0	0	4	59	994
WEST JORDAN PD	794	575	1,369	0	0	0	40	1	0	0	1	136	1,546

NIBRS Crimes Against Society													
	Drug/N	arcotic O	offenses		mbli ffens			P	rosti Offe		n		
Agency Name	Drug Equipment Violations	Drug/Narcotic Violations	Drug/Narcotic Offenses Total	Betting/Wagering	Gambling Equipment Violations	Gambling Offenses Total	Pornography/Obscene Material	Prostitution	Assisting or Promoting Prostitution	Operating/Promoting/Assisting	Prostitution Offenses Total	Weapon Law Violations	Crimes Against Society Total
SANDY PD	472	409	881	0	0	0	18	0	2	0	2	56	957
SALT LAKE COUNTY													
TOTAL	7,443	7,154	14,597	0	10	10	174	449	26	1	476	1,281	16,538
EDIDAIM DD	0	10	20	0	0	0	1	0	0	0	0	-	24
EPHRAIM PD MT. PLEASANT PD	9	19 4	28 4	0	0	0	0	0	0	0	0	5 1	34 5
SANPETE COUNTY	U	4	4	U	U	U	U	U	U	U	U	1	J
TOTAL	9	23	32	0	0	0	1	0	0	0	0	6	39
								_					
GRANTSVILLE PD	181	143	324	0	0	0	6	0	0	0	0	23	353
TOOELE COUNTY													
TOTAL	181	143	324	0	0	0	6	0	0	0	0	23	353
	T							1					
VERNAL PD	345	310	655	0	0	0	7	2	0	0	2	25	689
UINTAH COUNTY SHERIFF	160	183	343	0	0	0	14	1	0	0	1	18	376
NAPLES PD	38	41	79	0	0	0	0	0	0	0	0	5	84
UINTAH COUNTY	30	11	7 7	U	0	0	0	U	0	U	0	3	01
TOTAL	543	534	1,077	0	0	0	21	3	0	0	3	48	1,149
SARATOGA SPRINGS													
PD	180	173	353	0	0	0	0	0	0	0	0	34	387
PLEASANT GROVE PD	215	176	391	0	0	0	0	0	0	0	0	9	400
PROVO PD	606	534	1,140	0	0	0	0	0	0	0	0	84	1,224
SPANISH FORK PD	30	23	53	0	0	0	0	0	0	0	0	4	57
SALEM PD	0	0	0	0	0	0	0	0	0	0	0	0	0
BRIGHAM YOUNG UNIVERSITY PD	2	5	7	0	0	0	0	0	0	0	0	0	7
LINDON PD	34	33	67	0	0	0	0	0	0	0	0	4	71
UTAH COUNTY	34	33	07	U	U	U	U	U	U	U	U	4	/1
SHERIFF	942	822	1,764	0	0	0	0	3	0	0	3	152	1,919
UTAH COUNTY TOTAL	2,009	1,766	3,775	0	0	0	0	3	0	0	3	287	4,065
													,

NIBRS Crimes Against Society NIBRS Crimes Against Society													
	Drug/N	arcotic O	ffenses		mbli ffens			P		tutio nses	n		
Agency Name	Drug Equipment Violations	Drug/Narcotic Violations	Drug/Narcotic Offenses Total	Betting/Wagering	Gambling Equipment Violations	Gambling Offenses Total	Pornography/Obscene Material	Prostitution	Assisting or Promoting Prostitution	Operating/Promoting/Assisting	Prostitution Offenses Total	Weapon Law Violations	Crimes Against Society Total
WASATCH COUNTY	125	140	275	0	0	0	0	0	0	0	0	0	202
SHERIFF WASATCH COUNTY	135	140	275	0	0	0	0	0	0	0	0	8	283
TOTAL	135	140	275	0	0	0	0	0	0	0	0	8	283
ST. GEORGE PD	693	698	1,391	0	0	0	16	31	1	0	32	48	1,487
HURRICANE PD	199	218	417	0	0	0	7	0	0	0	0	16	440
LA VERKIN PD	24	24	48	0	0	0	3	0	0	0	0	1	52
SPRINGDALE PD	23	26	49	0	0	0	0	0	0	0	0	7	56
WASHINGTON CITY													
PD	168	167	335	0	0	0	6	0	0	0	0	8	349
SANTA CLARA/IVINS PUBLIC SAFETY	90	93	183	0	0	0	0	0	0	0	0	5	188
WASHINGTON	70	75	103	U	0	O	0	0	0	0	U	5	100
COUNTY SHERIFF	205	235	440	0	0	0	12	0	0	0	0	7	459
DIXIE STATE													
UNIVERSITY PD	9	16	25	0	0	0	0	0	0	0	0	0	25
WASHINGTON	4.444	4 455	0.000	0	0	0		0.4	4	0	0.0	0.0	2.056
COUNTY TOTAL	1,411	1,477	2,888	0	0	0	44	31	1	0	32	92	3,056
WAYNE COUNTY													
SHERIFF	6	11	17	0	0	0	0	0	0	0	0	1	18
WAYNE COUNTY													
TOTAL	6	11	17	0	0	0	0	0	0	0	0	1	18
PLEASANT VIEW PD	9	16	25	0	0	0	1	0	0	0	0	3	29
WEBER COUNTY	9	10	23	U	U	U	1	U	U	U	U	3	27
SHERIFF	180	208	388	0	0	0	17	1	0	0	1	27	433
OGDEN PD	1,066	974	2,040	1	0	1	12	3	0	0	3	182	2,238
ROY PD	189	151	340	0	0	0	4	0	0	0	0	15	359
SOUTH OGDEN PD	252	214	466	0	0	0	2	0	0	0	0	32	500
NORTH OGDEN PD	67	84	151	0	0	0	0	1	0	0	1	9	161

		NI	BRS Crin	ies A	gain	st So		o rigan				DINO TO CO	
	Drug/N	Orug/Narcotic Offenses			mbli ffens			Prostitution Offenses					
Agency Name	Drug Equipment Violations	Drug/Narcotic Violations	Drug/Narcotic Offenses Total	Betting/Wagering	Gambling Equipment Violations	Gambling Offenses Total	Pornography/Obscene Material	Prostitution	Assisting or Promoting Prostitution	Operating/Promoting/Assisting	Prostitution Offenses Total	Weapon Law Violations	Crimes Against Society Total
HARRISVILLE PD	17	16	33	0	0	0	2	0	0	0	0	4	39
WEBER MORGAN NARCOTICS STRIKE FORCE	256	393	649	0	0	0	0	0	0	0	0	50	699
RIVERDALE PD	142	127	269	0	0	0	2	1	0	1	2	11	284
WEBER COUNTY TOTAL	2,178	2,183	4,361	1	0	1	40	6	0	1	7	333	4,742
TOTAL	21,501	21,018	42,519	1	16	17	426	503	28	3	534	2,696	46,192

NII	BRS OFFE	INSES		
Agency Name	Crimes Against Persons Total	Crimes Against Property Total	Crimes Against Society Total	Total NIBRS Offenses
LOGAN PD	410	1,548	700	2,658
UTAH STATE UNIVERSITY PD	10	65	26	101
CACHE-RICH DRUG TASK FORCE	0	3	214	217
CACHE COUNTY TOTAL	420	1,616	940	2,976
		,		,
CARBON COUNTY SHERIFF	63	180	172	415
PRICE PD	120	712	371	1,203
HELPER PD	16	68	56	140
CARBON COUNTY TOTAL	199	960	599	1,758
DAGGETT COUNTY SHERIFF DAGGETT COUNTY TOTAL	0	9	1	10
CLEARFIELD PD	340	840	332	1,512
SYRACUSE PD	134	464	396	994
CLINTON PD	132	450	247	829
WOODS CROSS PD WEST BOUNTIFUL PD	85 64	317 235	121 70	523 369
SUNSET PD	65	133	78	276
NORTH SALT LAKE PD	160	760	117	1,037
KAYSVILLE PD	114	417	238	769
DAVIS COUNTY TASK FORCE	0	6	145	151
CENTERVILLE PD	87	647	160	894
LAYTON PD DAVIS COUNTY SHERIFF	886 173	2,709 444	926 690	4,521 1,307
FARMINGTON PD	114	699	209	1,022
BOUNTIFUL PD	232	1,196	321	1,749
DAVIS COUNTY TOTAL	2,586	9,317	4,050	15,953

NI	BRS OFFE		es Agains	
Agency Name	Crimes Against Persons Total	Crimes Against Property Total	Crimes Against Society Total	Total NIBRS Offenses
ROOSEVELT PD	201	354	195	750
DUCHESNE COUNTY				
SHERIFF	161	413	256	830
DUCHESNE COUNTY TOTAL	362	767	451	1,580
TOTAL	302	707	431	1,300
MOAB PD	126	259	138	523
GRAND COUNTY TOTAL	126	259	138	523
SOUTHERN UTAH				
UNIVERSITY PD	4	43	6	53
IRON COUNTY TOTAL	4	43	6	53
WANTE DE	1 4 = 1	40	0=	0.5
KANAB PD	15	43	27	85
KANE COUNTY SHERIFF KANE COUNTY TOTAL	32 47	31 74	31 58	94 179
KANE COUNTI TOTAL	47	/4	30	1/9
MILLARD COUNTY				
SHERIFF	154	256	245	655
MILLARD COUNTY				
TOTAL	154	256	245	655
MORGAN COUNTY				
SHERIFF	12	72	17	101
MORGAN COUNTY TOTAL	12	72	17	101
TOTAL	12	12	1/	101
UTAH TRANSIT				
AUTHORITY POLICE				
DEPARTMENT	152	2,099	603	2,854
UTAH DIVISION OF				
WILDLIFE RESOURCES	2	33	86	121
UTAH STATE PARKS				
AND RECREATION	18	56	293	367

NII	BRS OFFE	NSES		
Agency Name	Crimes Against Persons Total	Crimes Against Property Total	Crimes Against Society Total	Total NIBRS Offenses
UTAH HIGHWAY				
PATROL	319	440	8,462	9,221
STATE AGENCY TOTAL	491	2,628	9,444	12,563
		·		·
WEST VALLEY CITY PD	2,551	8,363	3,230	14,144
SALT LAKE CITY PD	4,839	19,252	5,164	29,255
UNIFIED POLICE DEPT.	·	•	,	,
OF GREATER SALT LAKE	2,788	14,335	2,427	19,550
MURRAY PD	692	5,082	828	6,602
BLUFFDALE PD	63	275	145	483
DRAPER PD	385	1,610	531	2,526
SOUTH JORDAN PD	584	2,212	716	3,512
SOUTH SALT LAKE PD	719	2,987	994	4,700
WEST JORDAN PD	1,247	5,401	1,546	8,194
SANDY PD	857	4,218	957	6,032
SALT LAKE COUNTY TOTAL	14,725	63,735	16,538	94,998
		·		·
EPHRAIM PD	42	157	34	233
MT. PLEASANT PD	14	72	5	91
SANPETE COUNTY				
TOTAL	56	229	39	324
GRANTSVILLE PD	154	370	353	877
TOOELE COUNTY TOTAL	154	370	353	877
VERNAL PD	176	448	689	1,313
UINTAH COUNTY	1/0	110	007	1,010
SHERIFF	201	370	376	947
NAPLES PD	8	15	84	107
UINTAH COUNTY TOTAL	385	833	1,149	2,367
SARATOGA SPRINGS PD	167	481	387	1,035
PLEASANT GROVE PD	173	753	400	1,326
PROVO PD	834	3,217	1,224	5,275
		- /	,	-,=. 3

NI	BRS OFFE	ENSES		
Agency Name	Crimes Against Persons Total	Crimes Against Property Total	Crimes Against Society Total	Total NIBRS Offenses
SPANISH FORK PD	79	595	57	731
BRIGHAM YOUNG				
UNIVERSITY PD	23	213	7	243
LINDON PD	14	214	71	299
UTAH COUNTY SHERIFF	236	749	1,919	2,904
UTAH COUNTY TOTAL	1,526	6,222	4,065	11,814
WASATCH COUNTY SHERIFF WASATCH COUNTY	65	131	283	479
TOTAL	65	131	283	479
ST. GEORGE PD	797	2,696	1,487	4,980
HURRICANE PD	208	512	440	1,160
LA VERKIN PD	45	103	52	200
SPRINGDALE PD	14	45	56	115
WASHINGTON CITY PD	207	757	349	1,313
SANTA CLARA/IVINS PUBLIC SAFETY	75	259	188	522
WASHINGTON COUNTY SHERIFF	159	247	459	865
DIXIE STATE				003
UNIVERSITY PD	9	33	25	67
WASHINGTON COUNTY TOTAL	1,514	4,652	3,056	9,222
	,			
WAYNE COUNTY SHERIFF	10	9	18	37
WAYNE COUNTY TOTAL	10	9	18	37
WITH GOON IT TO THE	10	,	10	37
PLEASANT VIEW PD	49	172	29	250
WEBER COUNTY	1,			
SHERIFF	294	1,448	433	2,175
OGDEN PD	1,854	5,496	2,238	9,588
ROY PD	399	952	359	1,710
SOUTH OGDEN PD	122	512	500	1,134

NII	BRS OFFE	ENSES		
Agency Name	Crimes Against Persons Total	Crimes Against Property Total	Crimes Against Society Total	Total NIBRS Offenses
NORTH OGDEN PD	87	372	161	620
HARRISVILLE PD	54	367	39	460
WEBER MORGAN NARCOTICS STRIKE				
FORCE	10	25	699	734
RIVERDALE PD	107	772	284	1,163
WEBER COUNTY TOTAL	2,976	10,116	4,742	17,834
TOTAL	29,534	102,298	46,192	178,024

NIBRS Domestic Violence Analysis

The relationship shown in the following tables indicates the victim's relationship to the offender(s) i.e., "spouse" indicates that the victim in the incident was the spouse of the offender. *Other Family Member includes foster child.

	Domestic Violence Victim and Weapon Analysis																
Relationship of Victim to Offender	Asphyxiation	Blunt Object	Drugs/Narcotics/ Sleeping Pills	Fire/Incendiary Device	Firearm	Handgun	Knife/Cutting Instrument	Motor Vehicle	None	Other	Other Firearm	Personal Weapons	Poison	Rifle	Shotgun	Unknown	Total
Boyfriend/ Girlfriend	13	72	0	5	8	38	170	45	544	237	6	3,005	1	4	3	41	4,192
Child	3	23	5	2	7	46	36	12	424	293	0	1,708	0	0	4	60	2,623
Child of Boyfriend/ Girlfriend	0	7	0	1	0	10	10	1	54	26	0	174	0	0	0	2	285
Common- Law Spouse	2	4	1	0	0	6	8	0	20	12	0	83	0	1	0	1	138
Ex-Spouse	1	11	0	0	0	11	17	1	106	25	0	225	0	0	0	1	398
Grandchild	0	0	0	0	0	0	0	1	43	13	0	111	0	0	0	4	172
Grandparent	0	0	0	0	0	3	7	0	7	4	1	54	0	0	0	2	78
Homosexual Relationship	0	3	0	0	0	0	9	0	13	11	0	117	0	0	0	0	153
In-Law	0	2	0	0	1	16	3	2	34	21	0	114	0	0	0	4	197
Other Family Member	0	23	0	0	5	12	38	1	165	61	2	679	0	3	0	21	1,010
Parent	1	44	0	0	3	11	64	0	112	111	2	713	1	0	1	15	1,078
Sibling	0	26	0	0	2	11	58	4	135	65	3	814	0	1	1	15	1,135
Spouse	9	36	0	0	13	35	57	12	261	182	1	1,775	0	4	8	21	2,414
Stepchild	0	1	0	0	0	2	1	0	60	30	1	199	0	0	1	11	306
Stepparent	0	2	0	0	0	0	5	1	13	9	0	75	0	0	0	2	107
Stepsibling	0	0	0	0	0	0	1	0	13	2	0	33	0	0	0	2	51
Total	29	254	6	8	39	201	484	80	2,004	1,102	16	9,879	2	13	18	202	14,337

		Domesti	c Viol	lence Vi	ctim In	juries			
Victim Relationship to Offender	Apparent Broken Bones	Apparent Minor Injury	Loss of Teeth	None	Other Major Injury	Possible Internal Injury	Severe Laceration	Unconsciousness	Total
Boyfriend/ Girlfriend	8	2,157	6	1,535	87	31	38	45	3,907
Child of Boyfriend/ Girlfriend	0	75	0	150	3	2	2	0	232
Child	3	619	0	1,682	11	8	6	0	2,329
Common- Law Spouse	0	80	1	50	4	5	2	4	146
Grandchild	0	28	0	132	1	1	0	0	162
Grandparent	0	36	0	35	0	0	0	0	71
Homosexual Relationship	0	87	0	55	1 8	0	1 0	0 2	144
In-Law Other	U	102	U	88	8	1	U		201
Family									
Member	0	331	6	593	12	7	10	1	960
Parent	1	511	0	505	9	1	7	3	1,037
Sibling	2	466	0	589	5	7	11	1	1,081
Stepchild	0	86	0	203	0	2	1	0	292
Spouse	4	1,290	0	932	35	22	21	8	2,312
Stepparent	0	54	0	49	0	0	0	0	103
Stepsibling	0	7	0	42	0	0	0	0	49
Ex-Spouse	0	141	0	211	3	3	3	1	362
Total	18	6,070	13	6,851	179	90	102	65	13,388

	Offenses Committed Against Family Members														
Victim Relationship to Offender	Aggravated Assault	Arson	Burglary/Breaking &	Forcible Fondling	Forcible Rape	Forcible Sodomy	Incest	Intimidation	Kidnapping/ Abduction	Murder & Nonnegligent Manslaughter	Negligent Manslaughter	Robbery	Sexual Assault with an	Simple Assault	Total
Boyfriend/	=	,			400	10		222	106		0			0.644	4.004
Girlfriend Child	564 167	0	35	76 207	138 27	13 36	0	330 315	196	2	<u>0</u> 1	32	7	2,641	4,034
Child of Boyfriend/ Girlfriend	32	0	2	23	3	4	0	315	91	2	0	1	0	1,654	2,515
Common- Law Spouse	28	0	0	1	3	0	0	16	7	0	0	0	0	86	141
Grandchild	3	0	0	75	3	2	0	17	10	0	0	0	1	66	177
Grandparent	5	0	1	0	0	0	0	4	1	2	0	0	0	63	76
Homosexual Relationship	16	0	0	0	0	4	0	8	3	0	0	1	1	116	149
In-Law	15	0	4	9	3	0	0	34	8	0	0	1	0	137	211
Other Family	7.7	0	F	220	20	27	1	117	16	4	0	7	2	402	1 024
Member	77 142	0	5 6	239	39 0	27 0	0	117 76	16 9	1 2	0	7	0	492 801	1,024
Parent Sibling	126	0	2	153	27	44	8	78	7	0	0	2	3	640	1,052 1,090
Spouse	275	0	10	16	38	7	0	166	111	2	0	5	2	1,688	2,320
Stepchild	12	0	0	96	11	5	1	20	2	0	0	0	0	152	299
Stepparent	13	0	1	6	1	1	0	7	2	0	0	0	1	71	103
Stepsibling	1	0	0	27	5	3	0	2	0	0	0	3	0	8	49
Total	1,476	2	66	930	298	146	18	1,223	470	15	1	65	22	8,759	13,491

Group B Arrest Breakdown

NIBRS Group B Arrest Breakdown													
Agency	All Other Offenses	Bad Checks	Curfew/Loitering/Vagrancy Violations	Disorderly Conduct	Driving Under the Influence	Drunkenness	Family Offenses, Nonviolent	Liquor Law Violations	Peeping Tom	Runaway*	Trespass of Real Property	Total	
UTAH STATE UNIVERSITY PD CACHE-RICH	19	0	0	4	1	6	0	34	0	0	6	70	
DRUG TASK FORCE	2	0	0	1	0	0	0	1	0	0	0	4	
LOGAN PD	460	2	5	70	103	81	0	215	1	0	24	961	
CACHE COUNTY TOTAL	481	2	5	75	104	87	0	250	1	0	30	1,035	
CARBON COUNTY SHERIFF	53	0	0	6	8	15	7	10	0	0	7	106	
PRICE PD	34	0	0	26	15	33	21	18	3	0	55	205	
HELPER PD	8	0	0	3	4	0	2	8	0	0	4	29	
CARBON COUNTY TOTAL	95	0	0	35	27	48	30	36	3	0	66	340	
WOODS CROSS PD	1	0	0	0	1	1	0	0	0	0	0	3	
CLINTON PD WEST	25	0	0	0	11	11	1	28	0	0	3	79	
BOUNTIFUL PD	49	0	0	2	8	5	0	0	0	0	1	65	
SUNSET PD	17	0	8	2	6	16	2	2	0	0	10	63	
NORTH SALT LAKE PD	65	0	6	1	17	9	2	5	1	1	2	109	
KAYSVILLE PD	57	0	6	10	13	3	1	7	1	0	6	104	
CENTERVILLE PD	229	0	0	2	29	0	0	5	0	0	3	268	
LAYTON PD CLEARFIELD	111	2	37	78	208	30	22	60	2	0	42	592	
PD PD	110	0	13	28	39	10	12	51	0	0	42	305	
SYRACUSE PD	125	0	1	10	9	5	3	20	0	0	9	182	
BOUNTIFUL PD	149	0	2	7	31	20	12	8	0	1	11	241	
DAVIS COUNTY SHERIFF	293	0	14	0	71	3	0	13	0	0	5	399	
FARMINGTON PD DAVIS COUNTY	195	0	0	3	13	8	2	7	0	0	2	230	
TOTAL	1,426	2	87	143	456	121	57	206	4	2	136	2,640	

		N	IIBRS	Group	B Arı	est Br	eakd	own				
Agency	All Other Offenses	Bad Checks	Curfew/Loitering/Vagrancy Violations	Disorderly Conduct	Driving Under the Influence	Drunkenness	Family Offenses, Nonviolent	Liquor Law Violations	Peeping Tom	Runaway*	Trespass of Real Property	Total
DUCHESNE COUNTY SHERIFF	154	0	1	14	15	12	3	7	0	1	5	212
ROOSEVELT PD DUCHESNE	208	1	1	27	27	24	4	19	0	15	6	332
COUNTY TOTAL	362	1	2	41	42	36	7	26	0	16	11	544
MOAB PD	164	0	0	8	18	0	2	5	0	0	1	198
GRAND COUNTY TOTAL	164	0	0	8	18	0	2	5	0	0	1	198
KANE COUNTY					-							
SHERIFF	10	0	0	9	6	4	1	6	0	0	0	36
KANAB PD	1	2	1	10	4	5	0	4	0	0	1	28
KANE COUNTY TOTAL	11	2	1	19	10	9	1	10	0	0	1	64
MILLARD												
COUNTY SHERIFF	17	0	2	12	15	21	1	39	0	0	2	109
MILLARD COUNTY TOTAL	17	0	2	12	15	21	1	39	0	0	2	109
MORGAN												
COUNTY												
SHERIFF MORGAN	6	0	0	1	1	1	2	0	0	0	0	11
COUNTY TOTAL	6	0	0	1	1	1	2	0	0	0	0	11
UNIFIED POLICE DEPT. OF GREATER		_										
SALT LAKE	1,582	2	9	60	283	219	86	67	0	0	118	2,424
MURRAY PD SALT LAKE	114		29	43	75	97	39	24	U	U	92	515
CITY PD	3,811	0	4	177	371	670	83	230	0	0	852	6,198
SOUTH SALT LAKE PD	645	0	9	44	108	91	19	14	0	0	110	1,040
SANDY PD	1,481	1	0	21	172	23	51	20	0	0	46	1,815
WEST JORDAN PD	151	0	19	86	146	0	12	76	0	0	47	537

SOUTH JORDAN PD			N	IIBRS	Group	B Arı	rest Br	eakd	own				
SOUTH JORDAN PD	Agency	All Other Offenses	Bad Checks	Curfew/Loitering/Vagrancy Violations	Disorderly Conduct	Driving Under the Influence	Drunkenness	Family Offenses, Nonviolent	Liquor Law Violations	Peeping Tom	Runaway*	Trespass of Real Property	Total
SOUTH JORDAN PD	DRAPER PD	127	0	2	12	65	17	16	18	1	0	25	283
WEST VALLEY CITY PD 141 1 9 262 299 223 13 54 0 270 85 1,357 SALT LAKE COUNTY TOTAL 8,197 6 87 720 1,593 1,346 335 556 1 270 1,378 14,489 EPHRAIM PD 11 0 0 0 7 0 5 41 0 0 4 68 MT. PLEASANT PD 0 2 0 5 2 0 2 9 0 0 0 20 SANPETE COUNTY TOTAL 11 2 0 5 9 0 7 50 0 0 4 88 UTAH TRANSIT AUTHORITY PD 180 0 0 20 5 0 1 230 0 0 24 460 UTAH DIVISION 0 0 20 5 0 1 230 0 0 24 460	SOUTH JORDAN									0			197
CITY PD 141 1 9 262 299 223 13 54 0 270 85 1,357 SALT LAKE COUNTY TOTAL 8,197 6 87 720 1,593 1,346 335 556 1 270 1,378 14,489 EPHRAIM PD 11 0 0 0 7 0 5 41 0 0 4 68 MT. PLEASANT PD 0 2 0 5 2 0 2 9 0 0 0 20 SANPETE COUNTY TOTAL 11 2 0 5 9 0 7 50 0 0 4 88 UTAH TRANSIT AUTHORITY PD 180 0 0 20 5 0 1 230 0 0 24 460 UTAH DIVISION 0 0 20 5 0 1 230 0 0 24 460	BLUFFDALE PD	77	1	4	9	19	1	2	7	0	0	3	123
COUNTY TOTAL 8,197 6 87 720 1,593 1,346 335 556 1 270 1,378 14,489	CITY PD	141	1	9	262	299	223	13	54	0	270	85	1,357
MT. PLEASANT PD 0 2 0 5 2 0 2 9 0 0 0 20 SANPETE COUNTY TOTAL 11 2 0 5 9 0 7 50 0 0 4 88 UTAH TRANSIT AUTHORITY PD 180 0 0 20 5 0 1 230 0 0 24 460 UTAH DIVISION 0 0 20 5 0 1 230 0 0 24 460		8,197	6	87	720	1,593	1,346	335	556	1	270	1,378	14,489
MT. PLEASANT PD 0 2 0 5 2 0 2 9 0 0 0 20 SANPETE COUNTY TOTAL 11 2 0 5 9 0 7 50 0 0 4 88 UTAH TRANSIT AUTHORITY PD 180 0 0 20 5 0 1 230 0 0 24 460 UTAH DIVISION 0 0 20 5 0 1 230 0 0 24 460			1	1			1					ı	
SANPETE COUNTY TOTAL 11 2 0 5 9 0 7 50 0 0 4 88		11	0	0	0	7	0		41	0	0	4	68
COUNTY TOTAL 11 2 0 5 9 0 7 50 0 0 4 88		0	2	0	5	2	0	2	9	0	0	0	20
AUTHORITY PD 180 0 0 20 5 0 1 230 0 0 24 460 UTAH DIVISION		11	2	0	5	9	0	7	50	0	0	4	88
	AUTHORITY PD UTAH DIVISION OF WILDLIFE			-									460
UTAH STATE PARKS AND	UTAH STATE PARKS AND												366
UTAH HIGHWAY	UTAH HIGHWAY	2 010	0	0	42	1 646	140	15	100	0	2	60	4,940
STATE AGENCY	STATE AGENCY												5,828
	PD	197	0	1	8	46	0	10	3	0	0	2	267
TOOELE COUNTY TOTAL 197 0 1 8 46 0 10 3 0 0 2 267		197	0	1	8	46	0	10	3	0	0	2	267
UINTAH													
COUNTY		593	0	14	28	25	0	6	98	0	11	3	778
				1									852
	NAPLES PD		0				0			0		0	50
		1,242	1	16	98	69	0	18	196	0	30	10	1,680

		N	IIBRS	Group	B Arı	est Br	eakd	own				
Agency	All Other Offenses	Bad Checks	Curfew/Loitering/Vagrancy Violations	Disorderly Conduct	Driving Under the Influence	Drunkenness	Family Offenses, Nonviolent	Liquor Law Violations	Peeping Tom	Runaway*	Trespass of Real Property	Total
PROVO PD	191	3	0	122	79	23	22	99	0	0	268	807
SARATOGA SPRINGS PD	237	2	0	31	53	9	2	62	0	0	22	418
LINDON PD	109	0	0	8	14	2	1	8	0	0	3	145
SPANISH FORK PD	271	0	0	47	33	10	7	29	0	0	31	428
PLEASANT GROVE PD	206	0	0	18	43	9	4	12	0	0	9	301
UTAH COUNTY SHERIFF	294	0	0	23	153	14	7	197	0	0	118	806
BRIGHAM YOUNG UNIVERSITY PD UTAH COUNTY	2	0	0	1	0	0	0	0	0	0	0	3
TOTAL	1,310	5	0	250	375	67	43	407	0	0	451	2,908
WASATCH COUNTY SHERIFF WASATCH COUNTY TOTAL	264	0	0	2	33	15 15	1	18	0	0	19 19	352 352
DIXIE STATE												
UNIVERSITY PD	0	0	0	1	0	0	0	5	0	0	1	7
ST. GEORGE PD SANTA	752	0	49	67	194	129	6	194	0	0	104	1,495
CLARA/IVINS PUBLIC SAFETY	168	0	8	7	23	6	0	25	0	0	8	245
WASHINGTON CITY PD	84	0	0	2	15	19	2	15	0	0	9	146
SPRINGDALE PD	11	0	0	0	8	6	0	4	0	0	1	30
HURRICANE PD	163	0	17	8	37	15	1	81	0	0	21	343
WASHINGTON COUNTY SHERIFF	234	0	4	3	43	3	0	30	0	0	16	333
LA VERKIN PD	25	0	0	3	3	1	0	0	0	0	3	35
WASHINGTON COUNTY TOTAL	1,437	0	78	91	323	179	9	354	0	0	163	2,634
WEBER COUNTY SHERIFF	57	0	0	14	46	20	11	2	0	0	6	156

		N	IIBRS	Group	B Arı	rest Br	eakd	own				
Agency	All Other Offenses	Bad Checks	Curfew/Loitering/Vagrancy Violations	Disorderly Conduct	Driving Under the Influence	Drunkenness	Family Offenses, Nonviolent	Liquor Law Violations	Peeping Tom	Runaway*	Trespass of Real Property	Total
OGDEN PD	273	0	0	75	172	190	8	25	0	0	242	985
ROY PD	39	0	0	11	37	13	7	34	0	0	2	143
SOUTH OGDEN PD	29	0	0	12	30	11	0	7	0	0	5	94
NORTH OGDEN PD	6	0	0	2	4	6	2	0	0	0	1	21
RIVERDALE PD	33	1	0	25	22	18	4	20	0	0	10	133
HARRISVILLE PD	7	0	0	13	27	2	1	8	0	0	2	60
PLEASANT VIEW PD	1	0	0	2	0	1	2	0	0	0	0	6
WEBER MORGAN NARCOTICS STRIKE FORCE	37	0	0	2	0	2	0	0	0	0	0	41
WEBER COUNTY TOTAL	482	1	0	156	338	263	35	96	0	0	268	1,639
NIBRS AGENCIES GRAND TOTAL	21,509	27	373	2,034	5,798	2,640	670	3,269	17	338	2,908	39,583

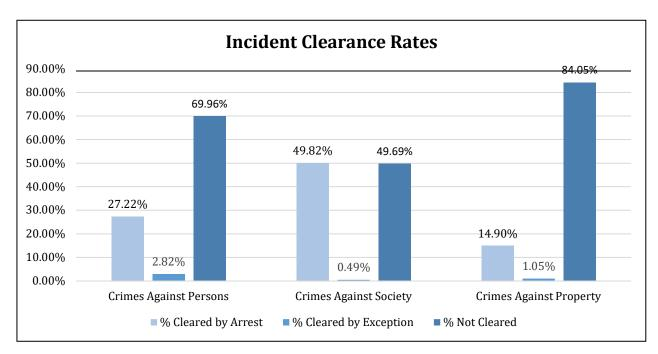
^{*}Not all agencies report Runaway data. The FBI no longer collects/publishes Runaway data.

NIBI	RS Group B A	Arrestees by	Sex		
Offense	Female	Percentage of Female	Male	Percentage of Male	Total
All Other Offenses	5,333	56.02%	13,648	54.62%	18,981
Bad Checks	12	0.13%	10	0.04%	22
Curfew/Loitering/Vagrancy					
Violations	98	1.03%	181	0.72%	279
Disorderly Conduct	397	4.17%	1,335	5.34%	1,732
Driving Under the Influence	1,408	14.79%	3,743	14.98%	5,151
Drunkenness	527	5.54%	1,821	7.29%	2,348
Family Offenses, Nonviolent	165	1.73%	409	1.64%	574
Liquor Law Violations	888	9.33%	1,858	7.44%	2,746
Peeping Tom	1	0.01%	8	0.03%	9
Trespass of Real Property	691	7.26%	1,973	7.90%	2,664
Total	9,520	100.00%	24,986	100.00%	34,506

				NIBRS G	roup E	Arrestee	es by Ra	ace					
Offense	Asian	Percentage of Asian	Black	Percentage of Black	American Indian or Alaska Native	Percentage of American Indian or Alaska Native	Native Hawaiian or Other Pacific Islander	Percentage of Native Hawaiian or Other Pacific Islander	Unknown	Percentage of Unknown Race	White	Percentage of White	Total
All Other Offenses	472	52.62%	1,114	60.74%	848	49.30%	5	23.81%	1,519	52.47%	15,023	55.36%	18,981
Bad Checks	1	0.11%	0	0.00%	0	0.00%	0	0.00%	2	0.07%	19	0.07%	22
Curfew/Loitering/Vagrancy Violations	7	0.78%	7	0.38%	4	0.23%	0	0.00%	33	1.14%	228	0.84%	279
Disorderly Conduct	67	7.47%	105	5.73%	80	4.65%	2	9.52%	171	5.91%	1,307	4.82%	1,732
Driving Under the Influence	125	13.94%	163	8.89%	127	7.38%	2	9.52%	527	18.20%	4,207	15.50%	5,151
Drunkenness	62	6.91%	120	6.54%	370	21.51%	3	14.29%	199	6.87%	1,594	5.87%	2,348
Family Offenses, Nonviolent	21	2.34%	25	1.36%	18	1.05%	2	9.52%	30	1.04%	478	1.76%	574
Liquor Law Violations	70	7.80%	120	6.54%	187	10.87%	3	14.29%	269	9.29%	2,097	7.73%	2,746
Peeping Tom	0	0.00%	0	0.00%	1	0.06%	0	0.00%	0	0.00%	8	0.03%	9
Trespass of Real Property	72	8.03%	180	9.81%	85	4.94%	4	19.05%	145	5.01%	2,178	8.03%	2,664
Total	897	100.00%	1,834	100.00%	1,720	100.00%	21	100.00%	2,895	100.00%	27,139	100.00%	34,506

Since only 75 of the reporting agencies submit NIBRS data, NIBRS statistics reflect only crimes reported by those jurisdictions. They do not reflect statewide data. For a list of all agencies that submit NIBRS data, see page 16.

Clearance Rates



*An offense cleared in 2018 may have occurred in a previous year.

Clearance by Arrest: The FBI's UCR program states that "an offense is cleared by arrest or solved for crime reporting purposes when at least one person is 1) arrested, 2) charged with the commission of the offense; and 3) turned over to the court for prosecution (whether following an arrest, court summons, or police notice)". Although no physical arrest is made, a clearance may be reported when the offender is a person under 18 years of age and is cited to appear in juvenile court or before other juvenile authorities.

Clearance by Exception: The FBI's UCR program states that "in certain situations, law enforcement is not able to follow the three outlined steps under 'Clearance by arrest' to clear offenses known to them", however; if the following questions can be answered 'yes', the offense is considered to be 'cleared by exception'.

- 1. Has the investigation definitely established the identity of the offender?
- 2. Is there enough information to support an arrest, charge, and turning over to the court for prosecution?
- 3. Is the exact location of the offender known so that the subject could be taken into custody now?
- 4. Is there some reason outside law enforcement control that precludes arresting, charging, and prosecuting the offender?

		(leara	nce Ra	tes					
				Cleare	d by Ex	ception				
Offense	Number of Incidents	Total Cleared by Arrest	Death of Offender	In Custody of Other Jurisdiction	Juvenile/No Custody	Prosecution Declined	Victim Refused to Cooperate	Total Cleared by Exception	Total Cleared	Percent Cleared
Crimes Against Persons										
Assault Offenses	21,309	8,039	5	8	33	341	446	833	8,872	41.63%
Homicide Offenses	59	33							33	55.93%
Kidnapping/Abduction	718	307		1	1	18	12	32	339	47.21%
Sex Offenses	7,143	385	3	2	7	176	110	298	683	9.56%
Sex Offenses, Non-Forcible	306	33				7	4	11	44	14.38%
Total Crimes Against										
Persons	29,535	8,797	8	11	41	542	572	1,174	9,971	33.76%
Crimes Against Property										
Arson	155	44				1	1	2	46	29.68%
Burglary/Breaking &					-					0.0404
Entering	8,035	640	1	11	2	17	45	76	716	8.91%
Counterfeiting/Forgery	2,710	489		6		12	15	33	522	19.26%
Destruction/Damage/	20.450	2.245	2	0	10	00	456	270	2.524	10 510/
Vandalism of Property	20,170	2,245	2	9	13	99	156	279 7	2,524	12.51%
Embezzlement Extention / Plackmail	135 162	34	1			1 1	5 1	2	41	30.37%
Extortion/Blackmail Fraud Offenses	11,946	510		9	1	31	<u>1</u> 54	95	605	5.06%
	•		0		7	91				
Larceny/Theft Offenses Motor Vehicle Theft	49,192 6,771	9,811 335	8	29 2	/	18	316 71	451 92	10,262 427	20.86%
Robbery	1,152	362	3	4		3	71	17	379	32.90%
Stolen Property Offenses	1,132	773	3	7	1	5	8	21	794	42.48%
Total Crimes Against	1,009	773		/	1	J	U	21	7.74	42.4070
Property	102,297	15,243	16	77	24	279	679	1,075	16,318	15.95%
Troporty	102,277	10)210	10	, ,		_,,	0,7	1,070	10,010	1017070
Crimes Against Society										
Drug/Narcotic Offenses	42,519	22,025	6	22	36	93	13	170	22,195	52.20%
Pornography/Obscene									·	
Material	426	70			3	11	4	18	88	20.66%
Prostitution Offenses	534	341	1			5	2	8	349	65.36%
Weapon Law Violations	2,696	569	2	3	2	16	5	28	597	22.14%
Total Crimes Against										
Society	46,175	23,005	9	25	41	125	24	224	23,229	50.31%
	4=0.00								10 71	
Grand Total	178,007	47,045	33	113	106	946	1,275	2,473	49,518	27.82%

Summary Reporting

The information in this section is presented in the Summary format. Information from NIBRS agencies is converted into what that agency would have submitted had it been a Summary agency. This allows for a more direct comparison between agencies.

Crime Rate per 1,000 indicates how many crimes occurred per every 1,000 residents of the jurisdiction. However, this does not always reflect an accurate picture of crime in the jurisdiction; it also does not necessarily mean that the residents of that jurisdiction are more or less likely to commit crime than residents of other jurisdictions.

Colleges and universities with their own police departments submit information about crimes that occur on campus property. However, these agencies have a "zero" population as the Census Bureau considers the students to be residents of the city or unincorporated area in which they live. Crimes reported by campus police departments are not always committed by students of the school. Many events that occur on a college or university campus can bring non-students onto the school's property. The makeup of the area immediately surrounding the college/university must also be taken into consideration.

Some agencies submitting data to Utah's UCR database include agencies that cover more than one city or county. Such agencies include Utah Division of Wildlife Resources, Utah Highway Patrol, Utah State Parks and Recreation, Utah Transit Authority PD, drug task forces, and other such agencies.

Throughout the course of a calendar year, existing law enforcement agencies could disband and new agencies could be formed. Some agencies do not always submit a full 12 months of data, while some agencies submit a combination of both Summary and NIBRS data.

The Arrest Data by Agency and the Adult and Juvenile Arrest totals are also presented in the Summary format so that more direct comparisons can be made between agencies.

Index Crimes by Agency

Data for the Index Crimes by Agency is compiled from information that local agencies submit to BCI. Refer to the Glossary section for definitions of the offenses listed below. Offenses are defined according to the FBI UCR program definitions, which may vary from the state crime statutes. Data seen here is reported as if each agency reported data using the Summary format.

*Rape as seen in this section follows the definition of "the carnal knowledge of a person, without the consent of the victim, including incidents where the victim is incapable of giving consent because of his/her age or because of his/her temporary or permanent mental or physical incapacity". Rape as reported under the Index Crimes by Agency section is not directly comparable to the FBI's *Crime in the United States* publication for rapes which includes other NIBRS sex offenses under its "revised" definition for rape. For more information regarding other types of sex offenses, please refer to the NIBRS section of the Crime in Utah report.

Index Crimes											
Agency	Population	Homicide*	Rape	Robbery	Aggravated Assault	Burglary	Larceny	Motor Vehicle Theft	Arson	Index Crime Totals	Crime Rate Per 1,000
BEAVER COUNTY SHERIFF	6,367	0	0	0	1	22	105	6	0	134	21.05
PERRY PD BOX ELDER COUNTY	5,043	0	4	1	2	16	65	7	0	95	18.84
SHERIFF BRIGHAM CITY PD	16,396 19,362	0	6 7	0	9	45 72	131	20 29	0	211	12.87
TREMONTON PD	8,764	0 1	3	0	5	30	261 107	14	1	391 161	20.19
GARLAND PD MANTUA PD	2,541 843	0	2	1			35 Submitted		1	57	22.43
WILLARD PD BOX ELDER COUNTY TOTALS	1,872 54,821	0	22	4	43	10	620	76	3	956	21.90 17.44
CACHE-RICH DRUG TASK FORCE		0	0	0	0	0	3	0	0	3	
UTAH STATE UNIVERSITY PD		0	0	1	0	8	37	0	0	46	
SMITHFIELD PD NORTH PARK PD	11,637 15,713	0	3	<u>0</u> 1	1 2	1 12	4 150	0 7	0	7 175	0.60 11.14
CACHE COUNTY SHERIFF	47,610	0	30	0	8	31	92	19	1	181	3.80
LOGAN PD	51,508	1	30	3	31	143	682	28	4	922	17.90

Index Crimes												
Agency	Population	Homicide*	Rape	Robbery	Aggravated Assault	Burglary	Larceny	Motor Vehicle Theft	Arson	Index Crime Totals	Crime Rate Per 1,000	
CACHE COUNTY	126.460	1	6.4	-	42	105	0.60	F 4	-	1 224	10.55	
TOTALS	126,468	1	64	5	42	195	968	54	5	1,334	10.55	
WELLINGTON PD	1,592		No Data Submitted									
UTAH STATE	1,372	I										
UNIVERSITY-												
EASTERN PD		0	1	0	0	0	6	0	0	7		
HELPER PD	2,075	0	0	0	5	12	33	2	0	52	25.06	
PRICE PD	8,201	0	2	3	29	59	424	8	0	525	64.02	
CARBON												
COUNTY SHERIFF	6,774	0	2	1	3	30	70	4	0	110	16.24	
EAST CARBON	0,774	U		1					U	110	10.24	
PD	1,558				I	No Data	Submitted	i				
CARBON												
COUNTY TOTALS	20,200	0	5	4	37	101	533	14	0	694	34.36	
DAGGETT COUNTY SHERIFF	1,026	0	0	0	0	1	2	0	0	3	2.92	
				Γ		· · · · · · · · · · · · · · · · · · ·						
LAYTON PD	78,052	2	45	17	58	243	1,239	73	5	1,682	21.55	
SYRACUSE PD	30,301	0	7	2	8	38	183	15	0	253	8.35	
CLINTON PD	22,179	1	2	2	9	17	266	18	0	315	14.20	
WOODS CROSS	11 (00	0	1	7	2	20	122	20	2	105	16.01	
PD	11,600	0	1	/	3	28	133	20	3	195	16.81	
WEST BOUNTIFUL PD	5,705	0	5	1	4	10	115	22		157	27.52	
SUNSET PD	5,304	0	3	0	12	12	64	5	1	97	18.29	
NORTH SALT	3,301	0		0	12	12	01	3		71	10.27	
LAKE PD	21,190	1	5	7	11	49	326	29	1	429	20.25	
KAYSVILLE PD	32,404	0	9	2	9	41	190	13	2	266	8.21	
CENTERVILLE	,											
PD	18,013	0	4	1	5	36	316	30		392	21.76	
DAVIS COUNTY												
TASK FORCE		0	0	0	0	0	0	0	0	0		
CLEARFIELD PD	31,558	0	15	8	36	68	340	51	2	520	16.48	
BOUNTIFUL PD	44,317	1	20	7	11	88	505	48	1	681	15.37	
DAVIS COUNTY	20.405			_	26	4.77	465	40	_	220	7.00	
SHERIFF	29,105	0	6	2	26	17	165	12	0	228	7.83	
FARMINGTON PD	25,006	0	6	1	8	39	246	21	4	325	13.00	
DAVIS COUNTY	23,000	U	U	1	U	37	240	41	7	343	13.00	
TOTALS	354,734	5	128	57	200	686	4,088	357	19	5,540	15.62	

Index Crimes											
Agency	Population	Homicide*	Rape	Robbery	Aggravated Assault	Burglary	Larceny	Motor Vehicle Theft	Arson	Index Crime Totals	Crime Rate Per 1,000
ROOSEVELT PD	6,962	0	7	2	6	28	155	23	0	221	31.74
DUCHESNE COUNTY SHERIFF	13,332	2	12	0	38	53	163	38	3	309	23.18
DUCHESNE											
COUNTY TOTALS	20,294	2	19	2	44	81	318	61	3	530	26.12
EMERY COUNTY SHERIFF	9,980				I	No Data	Submitted	l			
GARFIELD COUNTY SHERIFF	5,076				I	No Data	Submitted	d			
GRAND COUNTY SHERIFF	4,481	0	0	0	9	3	52	2	0	66	14.73
MOAB PD GRAND COUNTY	5,274	1	6	2	23	13	138	21	2	206	39.06
TOTALS	9,755	1	6	2	32	16	190	23	2	272	27.88
1011110	7)700	_	o l		02	10	170	20		2,2	27.00
PAROWAN PD	3,073	1	12	0	2	7	36	7	0	65	21.15
ENOCH PD	6,892	0	2	0	29	8	24	6	0	69	10.01
SOUTHERN UTAH UNIVERSITY PD		0	0	0	0	3	23	1	0	27	
CEDAR CITY PD	32,242	1	8	2	59	119	571	61	4	825	25.59
IRON COUNTY SHERIFF	9,571	0	7	0	30	38	75	17	2	169	17.66
BRAIN HEAD	0.4				I	No Data	Submitted	i			
MARSHAL IRON COUNTY	91										
TOTALS	51,869	2	29	2	120	175	729	92	6	1,155	22.27
10111110	01,007		L)		120	1/3	72)	76	U	1,100	<i>LL.L1</i>
JUAB COUNTY SHERIFF	5,396	0	1	0	0	7	26	8	0	42	7.78
NEPHI PD	6,037	0	5	1	3	21	72	7	0	109	18.06
JUAB COUNTY TOTALS	11,433	0	6	1	3	28	98	15	0	151	13.21
KANE COUNTY											
SHERIFF	2,414	0	0	0	8	4	14	2	0	28	11.60
KANAB PD	4,729	0	0	0	3	5	27	3	0	38	8.04
BIG WATER MARSHAL	500	0	0	0	1	0	0	0	0	1	2.00

Index Crimes											
Agency	Population	Homicide*	Rape	Robbery	Aggravated Assault	Burglary	Larceny	Motor Vehicle Theft	Arson	Index Crime Totals	Crime Rate Per 1,000
KANE COUNTY TOTALS	7,643	0	0	0	12	9	41	5	0	67	8.77
MILLARD COUNTY SHERIFF	12,949	0	7	1	17	34	140	17	3	219	16.91
MORGAN COUNTY SHERIFF	12,289	0	1	0	3	12	21	0	0	37	3.01
PIUTE COUNTY SHERIFF	1,405]	No Data	Submitte	d			
RICH COUNTY SHERIFF	2,418	0	0	0	0	6	30	1	0	37	15.30
WEST JORDAN PD	115,392	1	31	50	210	337	2,407	272	3	3,311	28.69
COTTONWOOD HEIGHTS PD GRANITE	34,054	0	7	12	24	103	638	46	2	832	24.43
SCHOOL DISTRICT PD WEST VALLEY		0	1	5	20	3	135	5	10	179	
CITY PD	137,132	9	153	148	609	733	3,443	717	13	5,825	42.48
ALTA MARSHAL	385	0	0	0	0	1	14	0	0	15	38.96
BLUFFDALE PD SOUTH JORDAN	14,648	0	1	0	10	50	100	26		187	12.77
UNIVERSITY OF UTAH PD	74,321	1	2	3	7	159 31	1,172 360	119	1	1,528	20.56
SANDY PD	97,057	0	51	21	84	404	1,941	254	5	2,760	28.44
SOUTH SALT LAKE PD	25,160	7	42	57	129	233	1,246	300	2	2,016	80.13
SALT LAKE CITY PD	202,633	11	219	413	814	1,573	9,514	1,291	31	13,866	68.43
MURRAY PD UNIFIED POLICE DEPT. OF GREATER SALT LAKE	49,675 312,840	5	35 145	149	403	1,205	2,285 6,699	297 1,201	14	3,207 9,821	31.39
DRAPER PD	46,257	0	31	7	43	114	745	79	4	1,023	22.12
HERRIMAN PD	44,877	0	7	2	5	24	69	10	0	117	2.61

Index Crimes											
Agency	Population	Homicide*	Rape	Robbery	Aggravated Assault	Burglary	Larceny	Motor Vehicle Theft	Arson	Index Crime Totals	Crime Rate Per 1,000
UNIFIED FIRE AUTHORITY INVESTIGATIONS		0	0	0	0	0	0	0	1	1	
SALT LAKE COUNTY TOTALS	1,154,431	36	739	924	2,520	5,396	30,768	4,635	93	45,111	39.08
SAN JUAN COUNTY SHERIFF	9,746	0	1	0	0	8	35	11	0	55	5.64
BLANDING PD	3,737				l	No Data	Submitted	1			
MONTICELLO PD	1,995	0	0	0	0	3	13	2	0	18	9.02
SAN JUAN COUNTY TOTALS	15,478	0	1	0	0	11	48	13	0	73	4.72
				_		_				_	
GUNNISON PD	3,539	0	0	0	1	0	3	1	0	5	1.41
SPRING CITY PD	1,053	0	0	0	0	6	14	0	0	20	18.99
MORONI PD	1,510	1			<u> </u>	No Data	Submitted	1			
FOUNTAIN GREEN PD	1,134	0	0	0	0	4	3	0	0	7	6.17
FAIRVIEW PD	1,314						Submitted				
EPHRAIM PD SANPETE COUNTY	7,302	0	4	1	8	6	83	1	0	103	14.11
SHERIFF	11,143	0	5	0	10	27	102	13	1	158	14.18
MT. PLEASANT PD	3,440	0	0	0	2	4	43	2	0	51	14.83
SANPETE COUNTY TOTALS	30,435	0	9	1	21	47	248	17	1	344	11.30
SEVIER COUNTY	10.060	0	4	1	7	20	0.4	11	0	126	12.51
SHERIFF	10,068	0	4 2	1	7 2	29 27	84	11	0	136	13.51
RICHFIELD PD AURORA PD	7,777	0	Z	0			205	15	0	251	32.27
	1,047	0	1	1	2		Submitted		0	٥٢	27 11
SALINA PD SEVIER COUNTY	2,560	0	1	1		21	59	11	0	95	37.11
TOTALS	21,452	0	7	2	11	77	348	37	0	482	22.47
IZAMAC DD	2.226				1	No Doto	Submitted	1			
KAMAS PD PARK CITY PD	2,226	0	2	2	47	14	194	18	0	277	32.62
SUMMIT COUNTY	8,491	U		<u> </u>	47	14	194	18	U	2//	32.02
SHERIFF	31,213	0	0	2	34	44	322	38	0	440	14.10
SUMMIT COUNTY TOTALS	41,930	0	2	4	81	58	516	56	0	717	17.10

Index Crimes											
Agency	Population	Homicide*	Rape	Robbery	Aggravated Assault	Burglary	Larceny	Motor Vehicle Theft	Arson	Index Crime Totals	Crime Rate Per 1,000
GRANTSVILLE PD	11,326	0	5	2	19	31	140	15	4	216	19.07
WENDOVER PD	1,461	0	3				Submitted		1	210	17.07
STOCKTON PD	680						Submitted				
TOOELE PD	35,065	1	35	17	51	110	939	94	6	1,253	35.73
TOOELE COUNTY SHERIFF	20,512	0	14	0	14	39	225	24	0	316	15.41
TOOELE COUNTY	20,012	U	11		11	37	225	21	U	310	10.11
TOTALS	69,044	1	54	19	84	180	1,304	133	10	1,785	25.85
UINTAH COUNTY											
SHERIFF	23,087	1	8	0	23	61	116	14	1	224	9.70
VERNAL PD	10,484	2	7	1	21	27	223	9	0	290	27.66
NAPLES PD UINTAH COUNTY	2,098	0	0	0	2	1	7	2	0	12	5.72
TOTALS	35,669	3	15	1	46	89	346	25	1	526	14.75
1011120	00,000	J	10		10	0,7	0.10		_	323	21170
LINDON PD	11,099	0	1	2	5	10	132	6	0	156	14.06
SPANISH FORK											
PD	40,095	0	4	2	6	29	295	28	0	364	9.08
MAPLETON PD	10,041	0	0	0	1	11	42	3	0	57	5.68
UTAH VALLEY UNIVERSITY PD		0	0	0	0	2	39	0	0	41	
UTAH COUNTY MAJOR CRIMES TASK FORCE		0	0	0	0	0	1	1	0	2	
SARATOGA											
SPRINGS PD	31,786	0	5	0	18	45	169	10	0	247	7.77
BRIGHAM YOUNG UNIVERSITY PD		0	1	0	5	0	165	4	0	175	
UTAH COUNTY ATTORNEY INVESTIGATIONS DIVISION		0	0	0	0	0	0	0	0	0	
LEHI PD	65,125	0	28	1	30	97	563	34	4	757	11.62
SALEM PD	8,496	0	0	0	1	10	57	2	0	70	8.24
SPRINGVILLE PD	33,824	0	9	2	11	52	542	37	1	654	19.34
PROVO PD	117,986	3	39	22	113	204	1,746	123	3	2,253	19.10
PLEASANT GROVE PD	39,641	1	7	0	22	62	338	26	0	456	11.50
PAYSON PD	20,079	0	3	1	6	54	254	10	1	329	16.39
OREM DPS	99,221	1	20	12	36	152	1,576	99	0	1,896	19.11
LONE PEAK PD	29,969	0	6	0	1	28	112	11	2	160	5.34

Index Crimes											
Agency	Population	Homicide*	Rape	Robbery	Aggravated Assault	Burglary	Larceny	Motor Vehicle Theft	Arson	Index Crime Totals	Crime Rate Per 1,000
AMERICAN FORK	40.266	0	0	1	10	26	641	25	2	726	17.00
PD CANTACHIN DD	40,366	0	8	0	13	36 21	641 78	25 15	0	726	17.99
SANTAQUIN PD UTAH COUNTY	13,548	U	3	U	1	21	/8	15	U	118	8.71
SHERIFF	60,404	1	21	2	26	35	325	25	0	435	7.20
UTAH COUNTY TOTALS	621 600	6	155	45	295	848	7.075	459	13	0 006	14.31
TUTALS	621,680	б	155	45	295	848	7,075	459	13	8,896	14.31
WASATCH COUNTY SHERIFF HEBER PD WASATCH	17,110 16,527	0	3 4	0	9 21	12 17	44 194	6 17	0	74 254	4.32 15.37
COUNTY TOTALS	33,637	0	7	1	30	29	238	23	0	328	9.75
SANTA CLARA/IVINS PUBLIC SAFETY WASHINGTON CITY PD HILDALE PD LA VERKIN PD	16,671 27,705 2,949 4,387	0 0	0 12	0 2	9 17 I	28 50 No Data	87 411 Submitted 41	10 15 i	0 0	134 507	8.04 18.30
HURRICANE PD	17,676	0	8	0	14	60	203	19	0	304	17.20
WASHINGTON COUNTY SHERIFF ST. GEORGE PD	14,273 86,202	0 3	7 34	1 19	29 126	31 219	71 1,061	16 95	1 7	156 1,564	10.93 18.14
SPRINGDALE PD DIXIE STATE UNIVERSITY PD	601	0	1	1	1	3	16 21	4	0	31	34.94
WASHINGTON COUNTY TOTALS	170,464	3	67	23	200	406	1,911	167	8	2,785	16.34
WAYNE COUNTY SHERIFF	2,720	0	0	0	2	0	6	0	0	8	2.94
SOUTH OGDEN PD WEBER MORGAN NARCOTICS	17,174	1	9	3	9	79	227	21	2	351	20.44
STRIKE FORCE		0	0	0	9	0	2	2	0	13	
PLEASANT VIEW PD	10,663	0	3	1	7	21	74	13	1	120	11.25
HARRISVILLE PD	6,678	0	4	1	1	21	187	16	2	232	34.74

Index Crimes											
Agency	Population	Homicide*	Rape	Robbery	Aggravated Assault	Burglary	Larceny	Motor Vehicle Theft	Arson	Index Crime Totals	Crime Rate Per 1,000
WEBER STATE UNIVERSITY PD		0	5	0	0	1	29	1	0	36	
NORTH OGDEN PD	19,771	2	3	1	2	34	176	23	0	241	12.19
ROY PD	38,834	0	16	6	28	86	369	52	0	557	14.34
OGDEN PD	87,616	5	62	82	267	396	2,320	375	0	3,507	40.03
WEBER COUNTY SHERIFF RIVERDALE PD	65,907 8,795	0	16	8	41 16	225 37	588 473	56 16	3	937	14.22 62.42
WEBER COUNTY TOTALS	255,438	8	119	108	380	900	4,445	575	15	6,550	25.64
UTAH TRANIST AUTHORITY PD UTAH STATE PARKS AND		0	0	11	14	1	1,542	45	2	1,615	
RECREATION		0	1	0	3	3	19	2	1	29	
UTAH DIVISION OF WILDLIFE RESOURCES		0	0	0	0	0	9	0	0	9	
UTAH HIGHWAY PATROL		0	2	2	50	8	155	16	2	235	
STATE AGENCY TOTALS		0	3	13	67	12	1,725	63	5	1,888	
GRAND TOTALS	3,161,105	69	1,465	1,219	4,291	9,606	56,861	6,924	187	80,622	25.50

^{*}Homicide Total includes Negligent Manslaughter and cannot be directly compared to other Homicide data within this report.

Arrest Data by Agency

Arrest data counts the number of persons arrested, not the number of charges that person is arrested for; nor does it count the number of offenses cleared by the arrest. If a person is arrested for more than one offense the reporting agency counts only the arrest for the most serious charge. An adult is a person 18 years of age or older; a juvenile is a person aged 17 or younger. Law enforcement agencies will report only those arrests made for offenses that occurred within their own jurisdictions.

Arrest Data by Agency										
Agency Name	Population	Adult	Adult Arrests Per 1,000	Juvenile	Juvenile Arrests Per 1,000	Total Arrests				
BEAVER COUNTY SHERIFF	6,367	161	25.29	25	3.93	186				
PERRY PD	5,043	81	16.06	0	0.00	81				
BOX ELDER COUNTY SHERIFF	16,396	126	7.68	57	3.48	183				
BRIGHAM CITY PD	19,362	226	11.67	62	3.20	288				
TREMONTON PD	8,764	104	11.87	24	2.74	128				
GARLAND PD	2,541	32	12.59	0	0.00	32				
MANTUA PD	843		No Data Submitted							
WILLARD PD	1,872	20	10.68	2	1.07	22				
BOX ELDER COUNTY TOTALS	54,821	589	10.74	145	2.64	734				
CACHE-RICH DRUG TASK FORCE		158		21		179				
UTAH STATE UNIVERSITY PD		98		3		101				
SMITHFIELD PD	11,637	9	0.77	0	0.00	9				
NORTH PARK PD	15,713	248	15.78	92	5.86	340				
CACHE COUNTY SHERIFF	47,610	934	19.62	193	4.05	1,127				
LOGAN PD	51,508	1,629	31.63	403	7.82	2,032				
CACHE COUNTY TOTALS	126,468	3,076	24.32	712	5.63	3,788				
WELLINGTON PD	1,592		No D	ata Subm	itted					
UTAH STATE UNIVERSITY-										
EASTERN PD		8		1		9				
HELPER PD	2,075	77	37.11	8	3.86	85				
PRICE PD	8,201	847	103.28	115	14.02	962				
CARBON COUNTY SHERIFF	6,774	244	36.02	39	5.76	283				
EAST CARBON PD	1,558		No D	ata Subm	itted					
CARBON COUNTY TOTALS	20,200	1,176	58.22	163	8.07	1,339				
	·									
DAGGETT COUNTY SHERIFF	1,026		No D	ata Subm	itted					

Arrest Data by Agency											
Agency Name	Population	Adult	Adult Arrests Per 1,000	Juvenile	Juvenile Arrests Per 1,000	Total Arrests					
CENTERVILLE PD	18,013	516	28.65	47	2.61	563					
SYRACUSE PD	30,301	470	15.51	175	5.78	645					
CLINTON PD	22,179	317	14.29	46	2.07	363					
WOODS CROSS PD	11,600	7	0.60	0	0.00	7					
WEST BOUNTIFUL PD	5,705	123	21.56	8	1.40	131					
SUNSET PD	5,304	47	8.86	16	3.02	63					
NORTH SALT LAKE PD	21,190	278	13.12	35	1.65	313					
FARMINGTON PD	25,006	355	14.20	82	3.28	437					
DAVIS COUNTY TASK FORCE		81		1		82					
LAYTON PD	78,052	1,620	20.76	427	5.47	2,047					
CLEARFIELD PD	31,558	648	20.53	252	7.99	900					
BOUNTIFUL PD	44,317	572	12.91	114	2.57	686					
DAVIS COUNTY SHERIFF	29,105	878	30.17	112	3.85	990					
KAYSVILLE PD	32,404	265	8.18	85	2.62	350					
DAVIS COUNTY TOTALS	354,734	6,177	17.41	1,400	3.95	7,577					
ROOSEVELT PD	6,962	492	70.67	142	20.40	634					
DUCHESNE COUNTY SHERIFF	13,332	473	35.48	63	4.73	536					
DUCHESNE COUNTY TOTALS	20,294	965	47.55	205	10.10	1,170					
EMERY COUNTY SHERIFF	9,980		No D	ata Subm	itted						
GARFIELD COUNTY SHERIFF	5,076		No D	ata Subm	itted						
	1 101	450	20 50		0.00	450					
GRAND COUNTY SHERIFF	4,481	178	39.72	0	0.00	178 414					
MOAB PD GRAND COUNTY TOTALS	5,274 9,755	375 553	71.10 56.69	39	7.39	592					
GRAND COUNTY TOTALS	9,733	333	30.09	37	4.00	392					
PAROWAN PD	3,073	44	14.32	0	0.00	44					
ENOCH PD	6,892	32	4.64	0	0.00	32					
SOUTHERN UTAH UNIVERSITY PD		1		0		1					
CEDAR CITY PD	32,242	778	24.13	131	4.06	909					
IRON COUNTY SHERIFF	9,571	366	38.24	5	0.52	371					
BRAIN HEAD MARSHAL	91		No D	ata Subm	itted						
IRON COUNTY TOTALS	51,869	1,221	23.54	136	2.62	1,357					
	 				ı						
JUAB COUNTY SHERIFF	5,396	181	33.54	6	1.11	187					
NEPHI PD	6,037	314	52.01	16	2.65	330					
JUAB COUNTY TOTALS	11,433	495	43.30	22	1.92	517					

A	rrest Data b	y Agency				Arrest Data by Agency						
Agency Name	Population	Adult	Adult Arrests Per 1,000	Juvenile	Juvenile Arrests Per 1,000	Total Arrests						
KANE COUNTY SHERIFF	2,414	86	35.63	5	2.07	91						
KANAB PD	4,729	60	12.69	5	1.06	65						
BIG WATER MARSHAL	500	16	32.00	0	0.00	16						
KANE COUNTY TOTALS	7,643	162	21.20	10	1.31	172						
MILLARD COUNTY SHERIFF	12,949	328	25.33	95	7.34	423						
MORGAN COUNTY SHERIFF	12,289	19	1.55	3	0.24	22						
	,											
PIUTE COUNTY SHERIFF	1,405		No D	ata Subm	itted							
RICH COUNTY SHERIFF	2,418	53	21.92	3	1.24	56						
WEST JORDAN PD	115,392	2,072	17.96	499	4.32	2,571						
UNIFIED FIRE AUTHORITY INVESTIGATIONS			No D	ata Subm	itted							
GRANITE SCHOOL DISTRICT PD		56		543		599						
WEST VALLEY CITY PD	137,132	4,864	35.47	791	5.77	5,655						
ALTA MARSHAL	385	4	10.39	0	0.00	4						
BLUFFDALE PD	14,648	234	15.97	73	4.98	307						
SOUTH JORDAN PD	74,321	915	12.31	195	2.62	1,110						
UNIVERSITY OF UTAH PD		163		2		165						
SANDY PD	97,057	2,909	29.97	637	6.56	3,546						
SOUTH SALT LAKE PD	25,160	1,871	74.36	129	5.13	2,000						
SALT LAKE CITY PD	202,633	12,831	63.32	680	3.36	13,511						
MURRAY PD	49,675	1,569	31.59	234	4.71	1,803						
UNIFIED POLICE DEPT. OF GREATER												
SALT LAKE	312,840	5,447	17.41	360	1.15	5,807						
HERRIMAN PD	44,877	52	1.16	22	0.49	74						
DRAPER PD	46,257	711	15.37	146	3.16	857						
COTTONWOOD HEIGHTS PD	34,054	1,228	36.06	181	5.32	1,409						
SALT LAKE COUNTY TOTALS	1,154,431	34,926	30.25	4,492	3.89	39,418						
CAN HIAN COUNTY CUEDIDE	0.746	200	20.72	0	0.00	200						
SAN JUAN COUNTY SHERIFF	9,746	280	28.73	0	0.00	280						
BLANDING PD	3,737	101		ata Subm		101						
MONTICELLO PD	1,995	101	50.63	0	0.00	101						
SAN JUAN COUNTY TOTALS	15,478	381	24.62	0	0.00	381						
GUNNISON PD	3,539	3	0.85	5	1.41	8						
SPRING CITY PD	1,053	19	18.04	2	1.41	21						
SEMING CITTED	1,055	19	10.04		1.90	21						

A	rrest Data b	y Agency				
Agency Name	Population	Adult	Adult Arrests Per 1,000	Juvenile	Juvenile Arrests Per 1,000	Total Arrests
MORONI PD	1,510		No D	ata Subm	itted	
FOUNTAIN GREEN PD	1,134	4	3.53	0	0.00	4
FAIRVIEW PD	1,314		No D	ata Subm	itted	
EPHRAIM PD	7,302	112	15.34	31	4.25	143
SANPETE COUNTY SHERIFF	11,143	180	16.15	108	9.69	288
MT. PLEASANT PD	3,440	35	10.17	7	2.03	42
SANPETE COUNTY TOTALS	30,435	353	11.60	153	5.03	506
SEVIER COUNTY SHERIFF	10,068	205	20.36	37	3.68	242
RICHFIELD PD	7,777	293	37.68	63	8.10	356
AURORA PD	1,047			ata Subm	l	
SALINA PD	2,560	45	17.58	0	0.00	45
SEVIER COUNTY TOTALS	21,452	543	25.31	100	4.66	643
22/102 0101 200 100 010						
UTAH TRANSIT AUTHORITY PD		1,787		72		1,859
UTAH DIVISION OF WILDLIFE RESOURCES		72		8		80
UTAH STATE PARKS AND RECREATION		533		35		568
UTAH HIGHWAY PATROL		10,894		224		11,118
STATE AGENCY TOTALS		13,286		339		13,625
KAMAS PD	2,226		No D	ata Subm	itted	
PARK CITY PD	8,491	282	33.21	26	3.06	308
SUMMIT COUNTY SHERIFF	31,213	742	23.77	58	1.86	800
SUMMIT COUNTY TOTALS	41,930	1,024	24.42	84	2.00	1,108
an Aymayyy 1 = 55						
GRANTSVILLE PD	11,326	532	46.97	50	4.41	582
WENDOVER PD	1,461		ı	ata Subm		
STOCKTON PD	680	4	5.88	0	0.00	4
TOOELE PD	35,065	1,715	48.91	456	13.00	2,171
TOOELE COUNTY SHERIFF	20,512	1,002	48.85	79	3.85	1,081
TOOELE COUNTY TOTALS	69,044	3,253	47.11	585	8.47	3,838
UINTAH COUNTY SHERIFF	23,087	976	42.27	152	6.58	1,128
VERNAL PD	10,484	1,424	135.83	184	17.55	1,608
NAPLES PD	2,098	66	31.46	8	3.81	74
UINTAH COUNTY TOTALS	35,669	2,466	69.14	344	9.64	2,810
LINDON PD	11,099	248	22.34	30	2.70	278
BITTOUTT D	11,077	470	44.37	J U	4.70	270

A	rrest Data b	v Agencv				
Agency Name	Population	Adult	Adult Arrests Per 1,000	Juvenile	Juvenile Arrests Per 1,000	Total Arrests
SPANISH FORK PD	40,095	448	11.17	86	2.14	534
MAPLETON PD	10,041	122	12.15	51	5.08	173
UTAH VALLEY UNIVERSITY PD		145		7		152
UTAH COUNTY MAJOR CRIMES TASK FORCE		443		13		456
SARATOGA SPRINGS PD	31,786	727	22.87	196	6.17	923
BRIGHAM YOUNG UNIVERSITY PD	, -	38		1		39
UTAH COUNTY ATTORNEY INVESTIGATIONS DIVISION		3		0		3
LEHI PD	65,125	1,194	18.33	251	3.85	1,445
SALEM PD	8,496	255	30.01	59	6.94	314
SPRINGVILLE PD	33,824	817	24.15	143	4.23	960
PROVO PD	117,986	2,334	19.78	405	3.43	2,739
PLEASANT GROVE PD	39,641	671	16.93	108	2.72	779
PAYSON PD	20,079	669	33.32	154	7.67	823
OREM DPS	99,221	3,022	30.46	364	3.67	3,386
LONE PEAK PD	29,969	146	4.87	63	2.10	209
AMERICAN FORK PD	40,366	1,006	24.92	241	5.97	1,247
SANTAQUIN PD	13,548	311	22.96	43	3.17	354
UTAH COUNTY SHERIFF	60,404	2,173	35.97	422	6.99	2,595
UTAH COUNTY TOTALS	621,680	14,772	23.76	2,637	4.24	17,409
WASATCH COUNTY SHERIFF	17,110	525	30.68	42	2.45	567
HEBER PD	16,527	529	32.01	119	7.20	648
WASATCH COUNTY TOTALS	33,637	1,054	31.33	161	4.79	1,215
	00,001	_,	0 2.00			
SANTA CLARA/IVINS PUBLIC SAFETY	16,671	386	23.15	54	3.24	440
WASHINGTON CITY PD	27,705	638	23.03	2	0.07	640
HILDALE PD	2,949		No D	ata Subm	itted	
LA VERKIN PD	4,387	94	21.43	9	2.05	103
HURRICANE PD	17,676	651	36.83	141	7.98	792
WASHINGTON COUNTY SHERIFF	14,273	716	50.16	75	5.25	791
ST. GEORGE PD	86,202	2,972	34.48	591	6.86	3,563
SPRINGDALE PD	601	72	119.80	0	0.00	72
DIXIE STATE UNIVERSITY PD		13		3		16
WASHINGTON COUNTY TOTALS	170,464	5,542	32.51	875	5.13	6,417
WAYNE COUNTY SHERIFF	2,720	4	1.47	0	0.00	4

Arrest Data by Agency						
Agency Name	Population	Adult	Adult Arrests Per 1,000	Juvenile	Juvenile Arrests Per 1,000	Total Arrests
SOUTH OGDEN PD	17,174	547	31.85	30	1.75	577
WEBER MORGAN NARCOTICS STRIKE FORCE		353		5		358
PLEASANT VIEW PD	10,663	26	2.44	0	0.00	26
HARRISVILLE PD	6,678	163	24.41	21	3.14	184
WEBER STATE UNIVERSITY PD		10		0		10
NORTH OGDEN PD	19,771	98	4.96	3	0.15	101
ROY PD	38,834	447	11.51	69	1.78	516
OGDEN PD	87,616	3,286	37.50	342	3.90	3,628
WEBER COUNTY SHERIFF	65,907	432	6.55	8	0.12	440
RIVERDALE PD	8,795	603	68.56	86	9.78	689
WEBER COUNTY TOTALS	255,438	5,965	23.35	564	2.21	6,529
GRAND TOTALS	3,161,105	98,544	31.17	13,292	4.20	111,836

Adult- an individual 18 years of age or older

Juvenile- an individual 17 years of age or younger

Arrest Data by Offense

Arrest data counts the number of persons arrested, not the number of charges that person is arrested for; nor does it count the number of offenses cleared by the arrest. If a person is arrested for more than one offense the reporting agency counts only the arrest for the most serious charge. An adult is a person 18 years of age or older; a juvenile is a person aged 17 or younger. Law enforcement agencies will report only those arrests made for offenses that occurred within their jurisdictions.

Arrest by Offense					
Offense	Adult	Juvenile	Total		
Murder and Non-Negligent Manslaughter	35	6	41		
Manslaughter by Negligence	7	0	7		
Rape	222	85	307		
Robbery	332	91	423		
Assault	1,556	199	1,755		
Burglary	776	162	938		
Larceny - Theft	11,059	2,322	13,381		
Motor Vehicle Theft	373	168	541		
Other Assaults	7,368	1,294	8,662		
Arson	37	24	61		
Part 1 Crime Arrests	21,765	4,351	26,116		
Forgery and Counterfeiting	663	11	674		
Fraud	947	45	992		
Embezzlement	27	4	31		
Stolen Property: Buy, Receive, Possess	906	109	1,015		
Vandalism	2,038	781	2,819		
Weapons: Carrying, Possessing, Etc.	784	147	931		
Prostitution	365	14	379		
Assisting or Promoting Prostitution	14	0	14		
Sex Offenses (Not Rape, Prostitution)	431	261	692		
Sale/Mfg. Opium/Cocaine or Derivative	531	7	538		
Sale/Mfg. Marijuana	611	52	663		
Sale/Mfg. Synthetic Narcotics	39	1	40		
Sale/Mfg. Dangerous Non-Narcotic Drugs	586	29	615		
Possess Opium/Cocaine or Derivative	2,322	16	2,338		
Possess Marijuana	7,940	1,733	9,673		
Possess Synthetic Narcotics	270	7	277		
Possess Dangerous Non-Narcotic Drugs	5,812	532	6,344		

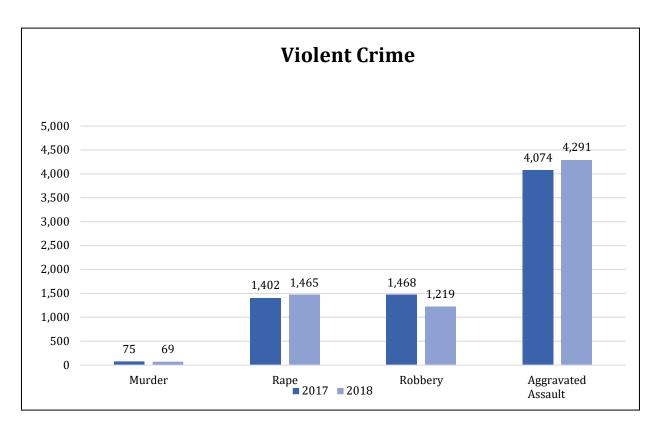
Arrest by Offense					
Offense	Adult	Juvenile	Total		
All Other Gambling	1	1	2		
Offenses against Family and Children	1,518	25	1,543		
Driving Under the Influence	7,448	96	7,544		
Liquor Laws	3,281	742	4,023		
Drunkenness	2,912	58	2,970		
Disorderly Conduct	2,013	366	2,379		
Vagrancy	74	46	120		
All Other Offenses (Not Traffic)	35,244	3,251	38,495		
Suspicion	6	1	7		
Human Trafficking/Commercial Sex Acts	1	0	1		
Part 2 Crime Arrests	76,784	8,335	85,119		
Grand Totals	98,549	12,686	111,235		


^{*}Not all offenses are currently able to be reported by all agencies.

Crime Trends

The following data reflects only those criminal statistics reported to the Utah Bureau of Criminal Identification through the UCR program. To see a list of non-reporting agencies, please refer to page 7.

Property by Type and Value	Stol	Stolen		ered
Property Category	2017	2018	2017	2018
Clothing and Furs	\$2,744,672	\$2,230,296	\$243,578	\$192,188
Consumable Goods	\$1,033,079	\$832,290	\$117,648	\$135,492
Currency, Notes, Etc.	\$9,176,085	\$9,447,971	\$196,995	\$150,517
Firearms	\$984,082	\$889,753	\$133,535	\$109,722
Household Goods	\$2,119,933	\$2,463,965	\$124,339	\$100,290
Jewelry and Precious Metals	\$6,635,230	\$6,387,432	\$286,197	\$241,805
Livestock	\$80,029	\$77,814	\$45,280	\$300
Locally Stolen Motor Vehicles	\$60,863,541	\$62,881,540	\$39,611,933	\$33,770,939
Miscellaneous	\$39,964,317	\$32,098,254	\$4,070,469	\$3,148,431
Office Equipment	\$4,296,075	\$4,348,542	\$281,547	\$273,741
Televisions, Radios, Stereos	\$2,434,641	\$1,861,292	\$174,738	\$89,911
Total	\$130,331,684	\$123,519,149	\$45,286,259	\$38,213,336





Homicide

The FBI's UCR program defines 'homicide' as "the willful (non-negligent) killing of one human being by another". *Homicides totals do not include Negligent Manslaughter.

Homicides by Agen	су
Agency	Homicides
Tremonton PD	1
Logan PD	2
Bountiful PD	1
Layton PD	1
North Salt Lake PD	1
Clinton PD	1
Duchesne County Sheriff	2
Moab PD	1
Cedar City PD	1
Unified Police Dept. of	
Greater Salt Lake	4
Murray PD	1
Salt Lake City PD	11
South Salt Lake PD	6
West Jordan PD	1
University of Utah PD	1
South Jordan PD	1
West Valley City PD	8
Tooele PD	1
Uintah County Sheriff	1
Vernal PD	2
Utah County Sheriff	1
Orem DPS	1
Pleasant Grove PD	1
Provo PD	2
St. George PD	3
Ogden PD	5
South Ogden PD	1
North Ogden PD	2
Grand Total	64

RELATIONSHIP					
Victim	Number	% of Total Relationships			
Family					
Spouse	4	3.92%			
Common Law	0	0.000/			
Spouse Parent	3	0.00% 2.94%			
Sibling	0	0.00%			
Child	4	3.92%			
Grandparent	2	1.96%			
Grandchild	0	0.00%			
In Law	0	0.00%			
Stepparent	0	0.00%			
Step Child	0	0.00%			
Step Sibling	2	1.96%			
Other Family	1	0.98%			
Total Family	16	15.69%			
Other Relationships					
Acquaintance	25	24.51%			
Friend	3	2.94%			
Neighbor	2	1.96%			
Babysittee	0	0.00%			
Girl/Boy Friend	6	5.88%			
Child of Boy/Girl Friend	2	1.96%			
Homosexual					
Relationship	0	0.00%			
Ex-Spouse	0	0.00%			
Employee	0	0.00%			
Employer	0	0.00%			
Otherwise Known	7	6.86%			
Stranger	12	11.76%			
Total Other	57	55.88%			
Relationship Unknown	29	28.43%			
Total	102	100.00%			

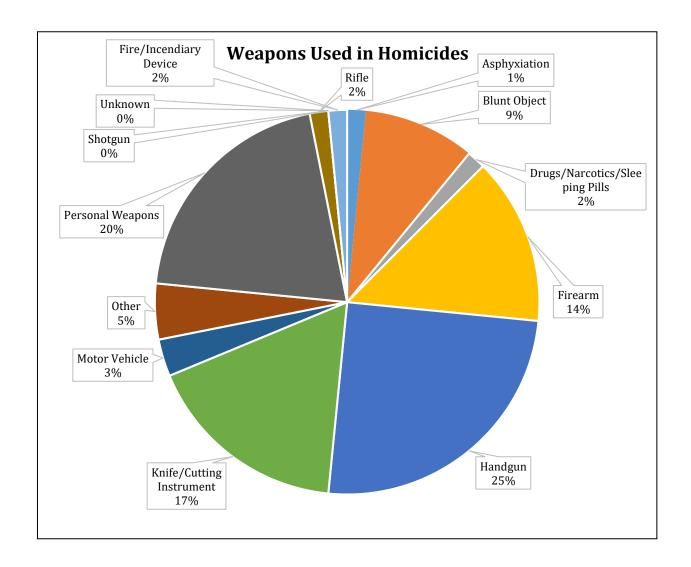
Circumstances	Homicides	% of Total
Argument	19	29.69%
Assault On Law Enforcement Officer	1	1.56%
Drug Dealing	0	0.00%
Gang - Organized Crime Involvement	2	3.13%
Juvenile Gang	0	0.00%
Lover's Quarrel	4	6.25%
Other Circumstances	21	32.81%
Other Felony Involved	2	3.13%
Unknown	15	23.44%
TOTAL	64	100.00%

There may be 2 circumstances per victim reported.

Weapons Used in Homicides					
Weapon	Times Used	% of Total Homicides			
Asphyxiation	1	1.56%			
Blunt Object	6	9.38%			
Drugs/Narcotics/Sleeping Pills	1	1.56%			
Firearm	9	14.06%			
Handgun	16	25.00%			
Knife/Cutting Instrument	11	17.19%			
Motor Vehicle	2	3.13%			
Other	3	4.69%			
Personal Weapons	13	20.31%			
Rifle	1	1.56%			
Shotgun	0	0.00%			
Unknown	0	0.00%			
Fire/Incendiary Device	1	1.56%			
Total	64	100.00%			

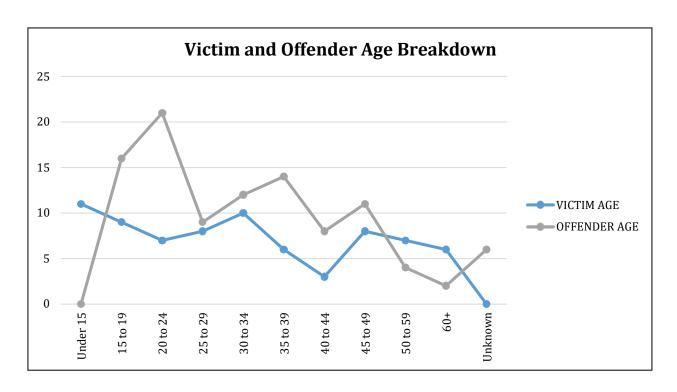
Multiple weapons may be involved in an offense; up to three weapons may be reported in a single offense.

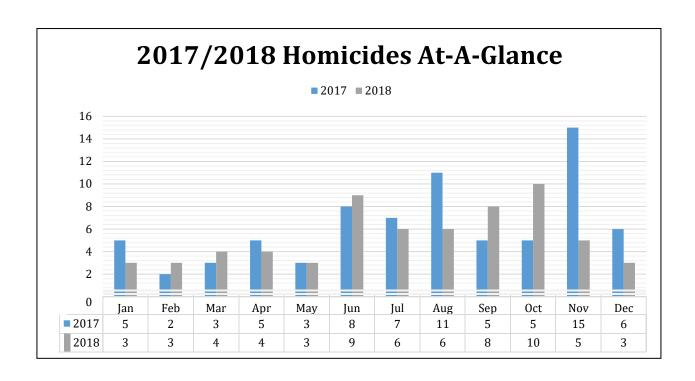
If the type of gun is not specified it will be listed in the "Firearm" category.

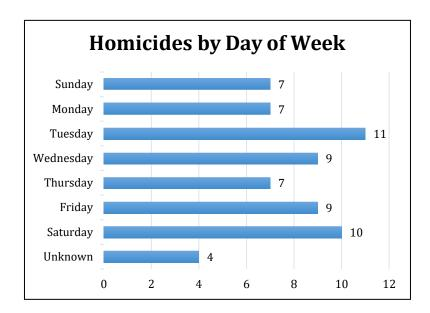


VICTIM	I	
Sex and Race of Victim	Number	% of Total Victims
Male		
White	31	48.44%
Black	3	4.69%
American Indian or Alaskan Native	0	0.00%
Asian	1	1.56%
Male/Unknown Race	3	4.69%
Male Native Hawaiian or Other Pacific Islander	1	1.56%
Total Male	39	60.94%
Female		
White	20	31.25%
Black	0	0.00%
American Indian or Alaskan Native	1	1.56%
Asian	1	1.56%
Native Hawaiian or Other Pacific Islander	0	0.00%
Female/Unknown Race	2	3.13%
Total Female	24	37.50%
Unknown Sex/Race	1	1.56%
Total White	51	79.69%
Total Black	3	4.69%
Total American Indian or Alaskan Native	1	1.56%
Total Asian	2	3.13%
Total Native Hawaiian or Other Pacific Islander	1	1.56%
Total With Unknown Sex or Race	6	9.38%
Total Victims	64	100.00%

OFFENDER			
Sex and Race of Offender	Number	% of Total Offenders	
Male			
White	51	54.26%	
Black	11	11.70%	
American Indian or Alaskan Native	2	2.13%	
Asian or Pacific Islander	3	3.19%	
Male/Unknown Race	6	6.38%	
Total Male	73	77.66%	
Female			
White	11	11.70%	
Black	1	1.06%	
American Indian or Alaskan Native	0	0.00%	
Asian or Pacific Islander	0	0.00%	
Female/Unknown Race	2	2.13%	
Total Female	14	14.89%	
Unknown Sex/Race	7	7.45%	
	1		
Total White	62	65.96%	
Total Black	12	12.77%	
Total American Indian or Alaskan Native	2	2.13%	
Total Asian or Pacific Islander	3	3.19%	
Total With Unknown Sex or Race	15	15.96%	
TOTAL	94	100.00%	





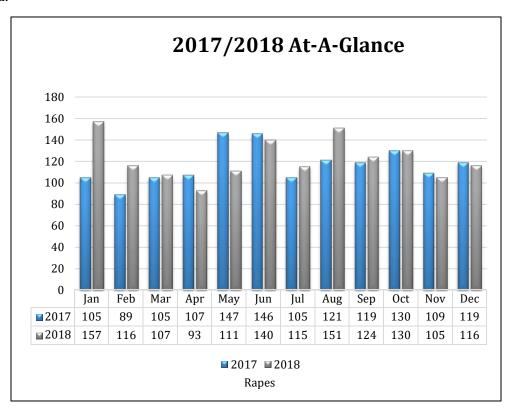


The time of the homicide represents the hour in which the homicide occurred. Homicides occurring at 0:00 took place between midnight and 12:59 a.m. Homicides occurring at 1:00 took place between 1:00 a.m. and 1:59 a.m., etc.

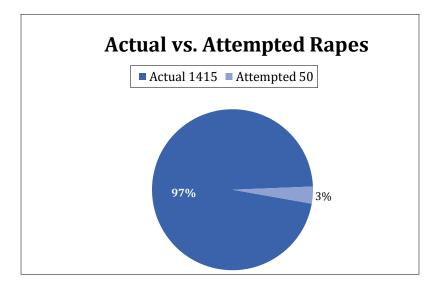
Homicides by Time of Day				
Time	Offenses	% of Total Homicides		
0:00	3	4.69%		
1:00	4	6.25%		
2:00	1	1.56%		
3:00	4	6.25%		
4:00	1	1.56%		
5:00	1	1.56%		
6:00	1	1.56%		
7:00	2	3.13%		
8:00	2	3.13%		
9:00	3	4.69%		
10:00	1	1.56%		
11:00	3	4.69%		
12:00	2	3.13%		
13:00	3	4.69%		
14:00	0	0.00%		
15:00	5	7.81%		
16:00	5	7.81%		
17:00	3	4.69%		
18:00	2	3.13%		
19:00	2	3.13%		
20:00	1	1.56%		
21:00	8	12.50%		
22:00	1	1.56%		
23:00	2	3.13%		
Unknown	4	6.25%		
Total	64	100.00%		

Rape

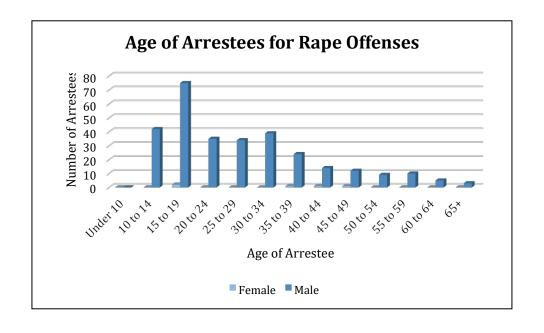
Rape, as defined in the FBI's UCR program, is the carnal knowledge of a person, without the consent of the victim. Sexual assaults and attempts to commit rape by force or threat of force are also included; however, statutory rape (without force) and other sex offenses are excluded.



Rape Offenses Cleared 2018			
Offenses	1,465		
Cleared	401		
Clearance Rate	27.37%		
NOTE: An offense cleared in			
2018 may have occurred in a			
previous year.			

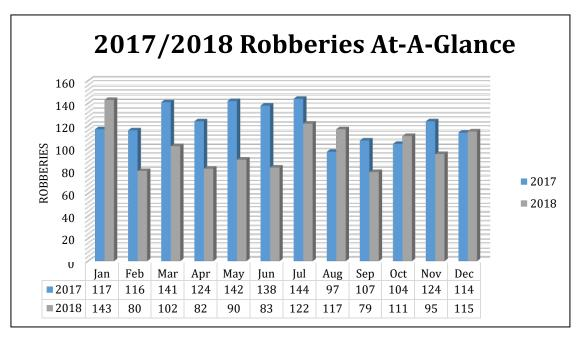


Age and Sex of Arrestees				
Age of Arrestee	Female	Male	Total	
Under 10	0	0	0	
10 to 14	0	42	42	
15 to 19	2	75	77	
20 to 24	0	35	35	
25 to 29	0	34	34	
30 to 34	0	39	39	
35 to 39	1	24	25	
40 to 44	1	14	15	
45 to 49	1	12	13	
50 to 54	0	9	9	
55 to 59	0	10	10	
60 to 64	0	5	5	
65+	0	3	3	
Total	5	302	307	



Robbery

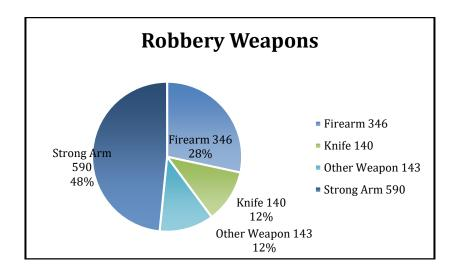
The FBI's UCR program defines robbery as "the taking or attempting to take anything of value under confrontational circumstances from the care, custody, or control of a person or persons by force or threat of force or violence and/or by putting the victim in fear of immediate harm".



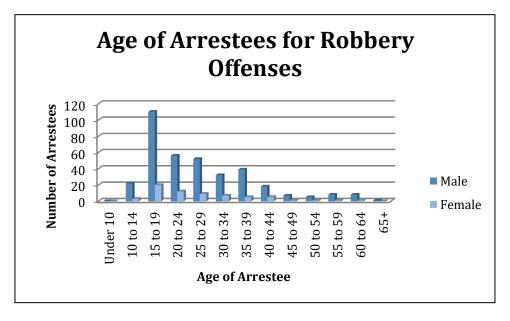
Robbery Offenses Cleared 2018			
Offenses	1,219		
Cleared 389			
Clearance Rate 31.91%			
NOTE: An offense cleared in			
2018 may have occurred in			
a previous year.			

Location of Robbery	Total Offenses	Value Stolen
Bank	40	\$ 380,285
Commercial House	259	\$ 113,999
Convenience Store	116	\$ 25,112
Highways, Streets, Alleys	259	\$ 188,787
Miscellaneous	207	\$ 279,274
Residence	184	\$ 298,539
Service Station	39	\$ 22,330
Total	1,104	\$1,308,326

^{*}Robberies without a value are not included in these totals.



Age and Sex of Arrestees				
Age of Arrestee	Male	Female	Total	
Under 10	0	0	0	
10 to 14	22	3	25	
15 to 19	110	20	130	
20 to 24	56	12	68	
25 to 29	52	9	61	
30 to 34	32	7	39	
35 to 39	39	5	44	
40 to 44	18	5	23	
45 to 49	7	1	8	
50 to 54	5	1	6	
55 to 59	8	1	9	
60 to 64	8	1	9	
65+	1	0	1	
Total	358	65	423	

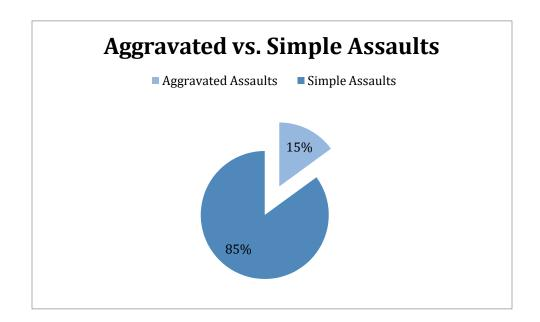


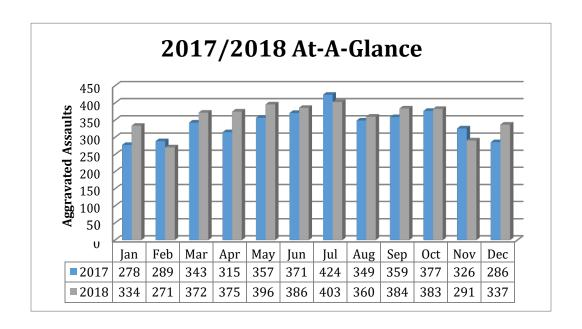
Aggravated Assault

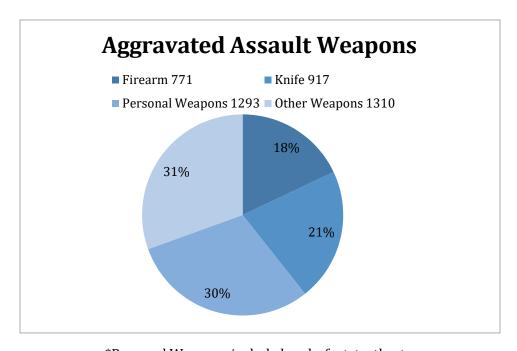
Aggravated assault is defined as an unlawful attack by one person upon another wherein the offender uses a weapon or displays a weapon in a threatening manner, or the victim suffers obvious severe or aggravated bodily injury involving apparent broken bones, loss of teeth, possible internal injury, severe laceration, or loss of consciousness.

Aggravated Assault Offenses Cleared - 2018		
Offenses	4,291	
Cleared	2,543	
Clearance Rate	59.26%	
NOTE: An offense cleared in 2018 may have occurred in a previous year.		

Aggravated vs. Simple Assaults		
Aggravated Assaults	4,291	
Simple Assaults	24,384	
Total Assaults	28,675	

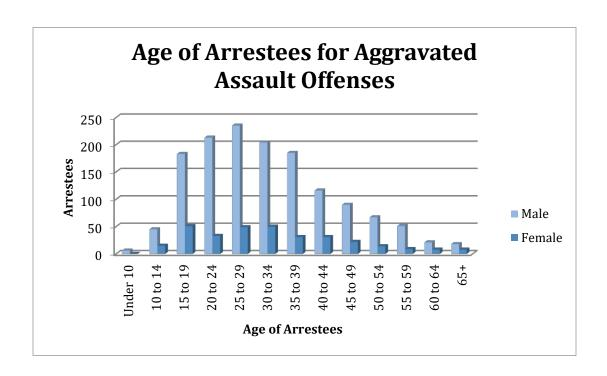






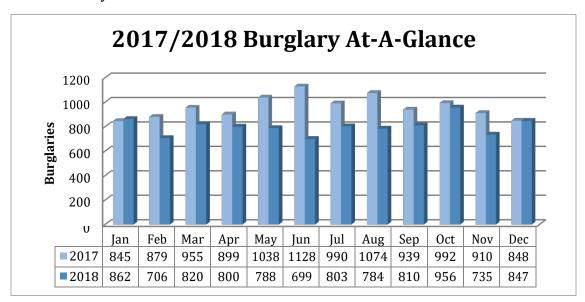
^{*}Personal Weapons include hands, feet, teeth, etc.

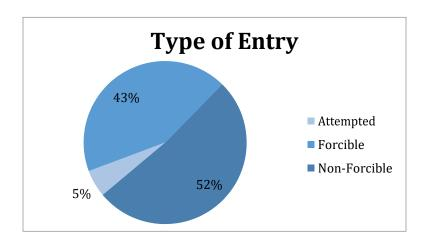
Age and Sex of Arrestees				
Age of Arrestee	Male	Female	Total	
Under 10	6	0	6	
10 to 14	45	15	60	
15 to 19	183	51	234	
20 to 24	213	33	246	
25 to 29	235	49	284	
30 to 34	204	50	254	
35 to 39	185	31	216	
40 to 44	116	31	147	
45 to 49	90	22	112	
50 to 54	67	14	81	
55 to 59	51	9	60	
60 to 64	21	8	29	
65+	18	8	26	
Total	1,434	321	1,755	



Burglary

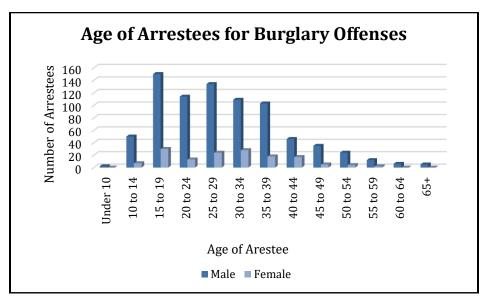
Burglary is defined as the unlawful entry into a building or other structure with the intent to commit a felony or theft.





Burglary Offenses Cleared - 2018			
Offenses	9,606		
Cleared	1,132		
Clearance Rate	11.78%		
NOTE: An offense cleared in 2018 may have occurred in a previous			
year.			

Age and Sex of Arrestees					
Age of Arrestee	Male	Female	Total		
Under 10	2	0	2		
10 to 14	50	7	57		
15 to 19	150	30	180		
20 to 24	114	13	127		
25 to 29	134	24	158		
30 to 34	109	28	137		
35 to 39	103	18	121		
40 to 44	46	17	63		
45 to 49	35	5	40		
50 to 54	24	4	28		
55 to 59	12	2	14		
60 to 64	6	0	6		
65+	5	0	5		
Total	790	148	938		



Premises and Time of Day	Offenses	Value Stolen
Residence		
Residence - Day	3,172	8,383,527
Residence - Night	1,815	3,647,241
Residence - Unknown	274	488,322
Residence Total	5,261	\$12,519,090
Non-Residence		
Non-Residence - Day	1,659	4,058,856
Non-Residence - Night	975	2,188,333
Non-Residence -		
Unknown	227	409,427
Non-Residence Total	2,861	\$6,656,616
Grand Total	8,122	\$19,175,706

^{*}Burglaries without a value are not included in these totals.

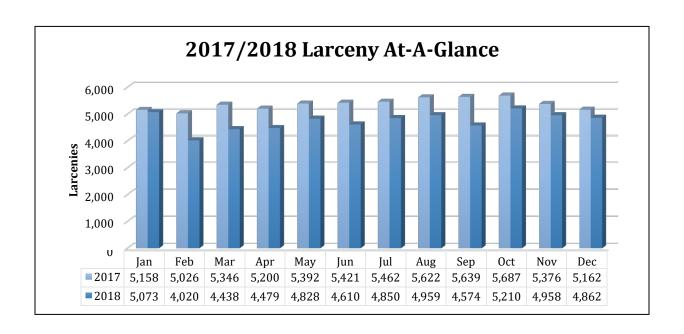
Larceny/Theft

The FBI's UCR program defines Larceny/Theft as the unlawful taking, carrying, leading, or riding away of property from the possession or constructive possession of another.

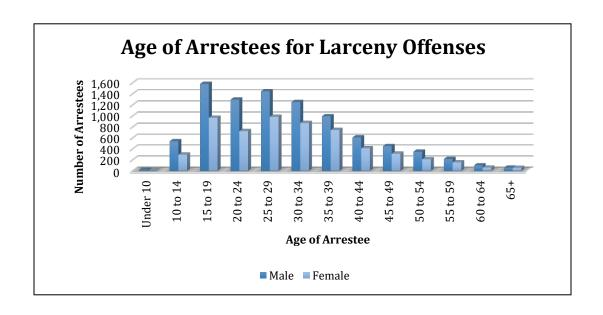
Larceny Type	Offenses	Value Stolen
All Other	17,774	\$23,771,571
Bicycles	2,581	\$1,762,703
Coin Machines	86	\$26,275
From Buildings	4,060	\$4,182,277
From Motor Vehicles	14,582	\$10,221,419
Pocket Picking	95	\$43,677
Purse Snatching	269	\$118,063
Shoplifting	13,112	\$2,405,393
Vehicle Parts &		
Accessories	2,889	\$2,618,498
Total	55,448	\$45,149,876

Larceny/Theft Offenses Cleared - 2018		
Offenses	56,861	
Cleared	13,148	
Clearance Rate	23.1%	
NOTE: An offense cleared		
in 2018 may have		
occurred in a previous		
year.		

^{*}Larcenies without a value are not included in these totals.



Age and Sex of Arrestees			
Age of Arrestee	Male	Female	Total
Under 10	18	2	20
10 to 14	539	294	833
15 to 19	1,580	967	2,547
20 to 24	1,294	723	2,017
25 to 29	1,445	984	2,429
30 to 34	1,250	871	2,121
35 to 39	993	744	1,737
40 to 44	609	410	1,019
45 to 49	450	312	762
50 to 54	348	211	559
55 to 59	215	153	368
60 to 64	99	60	159
65+	57	54	111
Total	8,897	5,785	14,682

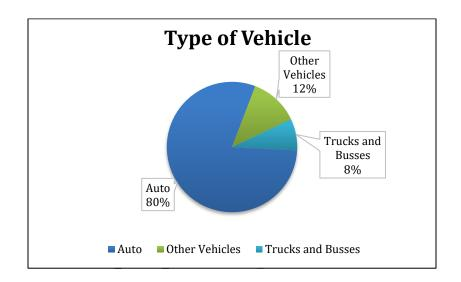


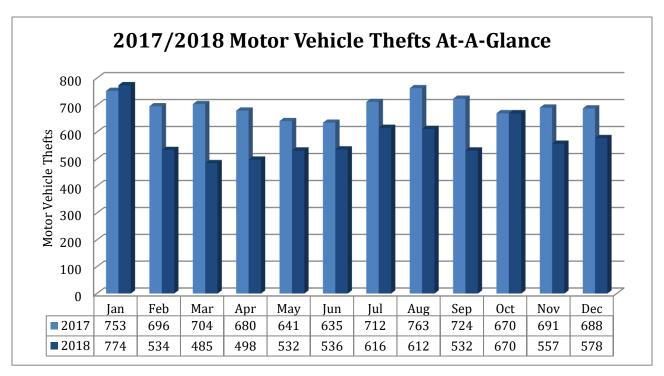
Motor Vehicle Theft

The Theft of a motor vehicle. A motor vehicle is defined as: "a self-propelled vehicle that runs on land surface and not on rails"; for example, sport utility vehicles, automobiles, trucks, buses, motorcycles, motor scooters, and all-terrain vehicles.

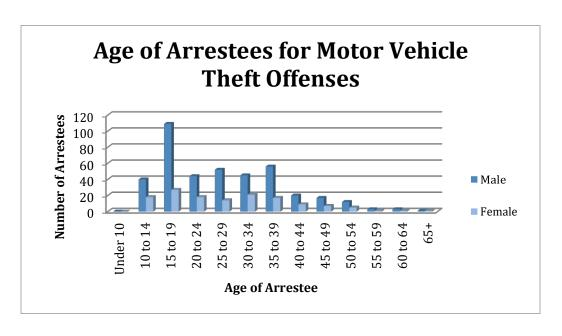
Motor Vehicle Theft Offenses Cleared 2018		
Offenses	6,924	
Cleared	783	
Clearance Rate	11.31%	
NOTE: An offense cleared in 2018 may have occurred in a previous year.		

Value of Motor Vehicles Stolen and Recovered - 2018		
Stolen	\$62,881,540	
Recovered	\$33,770,939	
Percent Recovered	53.7%	
NOTE: A vehicle recovered in 2018 may have been stolen in a previous year.		



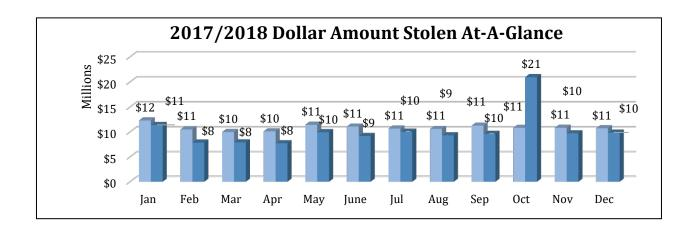


Age and Sex of Arrestees			
Age of Arrestee	Male	Female	Total
Under 10	0	0	0
10 to 14	40	18	58
15 to 19	109	27	136
20 to 24	44	18	62
25 to 29	52	14	66
30 to 34	45	21	66
35 to 39	56	17	73
40 to 44	20	9	29
45 to 49	17	7	24
50 to 54	12	5	17
55 to 59	3	1	4
60 to 64	3	1	4
65+	1	1	2
Total	402	139	541



Property Stolen and Recovered

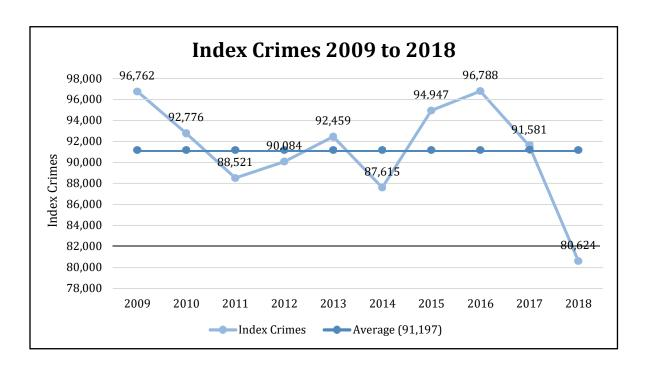
The following data reflects only those criminal statistics reported to BCI through the UCR program. To see a list of the non-participating agencies, please refer to page 7.

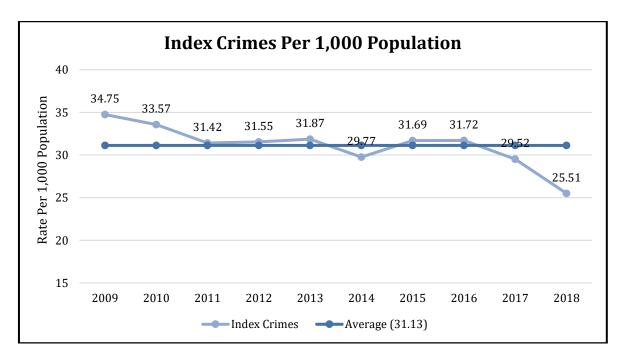


Property by Type and				
Value	Stolen		Recovered	
Property Category	2017	2018	2017	2018
Clothing and Furs	\$2,744,672	\$2,230,296	\$243,578	\$192,188
Consumable Goods	\$1,033,079	\$832,290	\$117,648	\$135,492
Currency, Notes, Etc.	\$9,176,085	\$9,447,971	\$196,995	\$150,517
Firearms	\$984,082	\$889,753	\$133,535	\$109,722
Household Goods	\$2,119,933	\$2,463,965	\$124,339	\$100,290
Jewelry and Precious Metals	\$6,635,230	\$6,387,432	\$286,197	\$241,805
Livestock	\$80,029	\$77,814	\$45,280	\$300
Locally Stolen Motor				
Vehicles	\$60,863,541	\$62,881,540	\$39,611,933	\$33,770,939
Miscellaneous	\$39,964,317	\$32,098,254	\$4,070,469	\$3,148,431
Office Equipment	\$4,296,075	\$4,348,542	\$281,547	\$273,741
Televisions, Radios, Stereos	\$2,434,641	\$1,861,292	\$174,738	\$89,911
Total	\$130,331,684	\$123,519,149	\$45,286,259	\$38,213,336

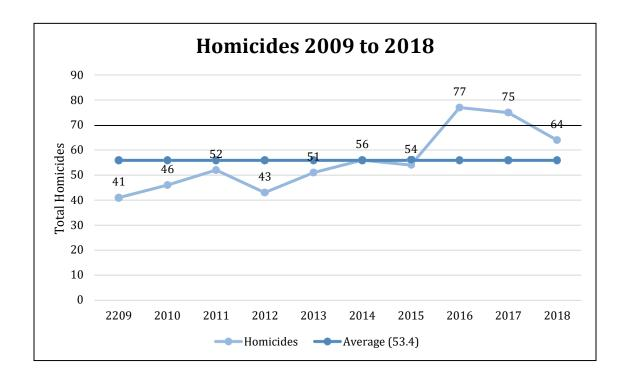
Recovery Rate for Stolen Property - 2018		
Stolen	\$123,519,149	
Recovered	\$38,213,336	
Recovery Rate	30.9%	

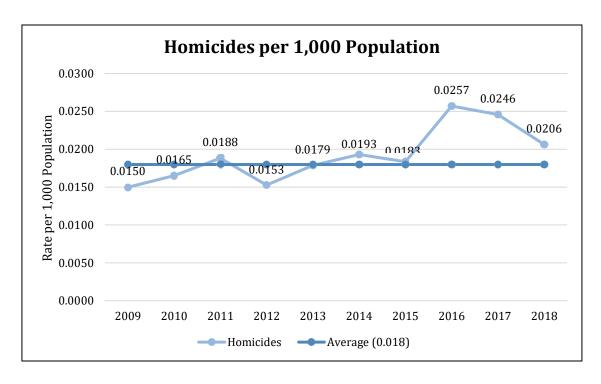
Ten Year Trends Index Crimes



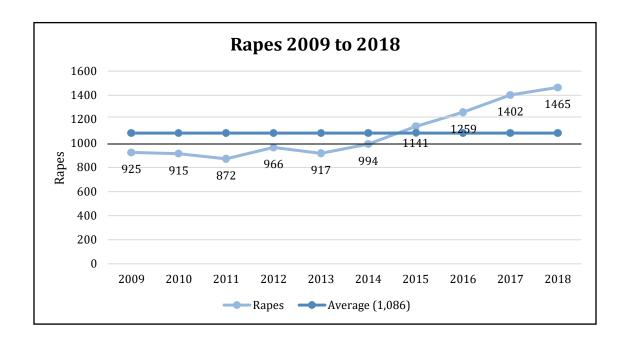


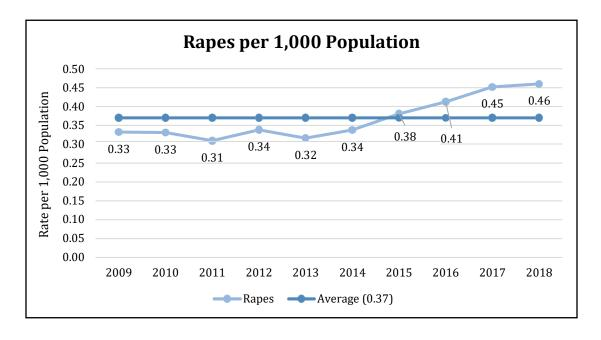
Homicides



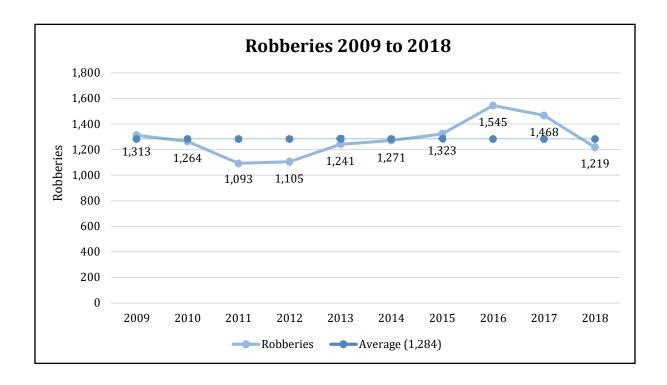


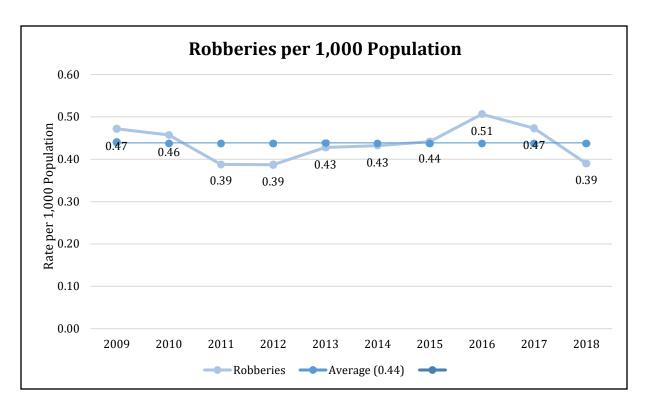
Rapes



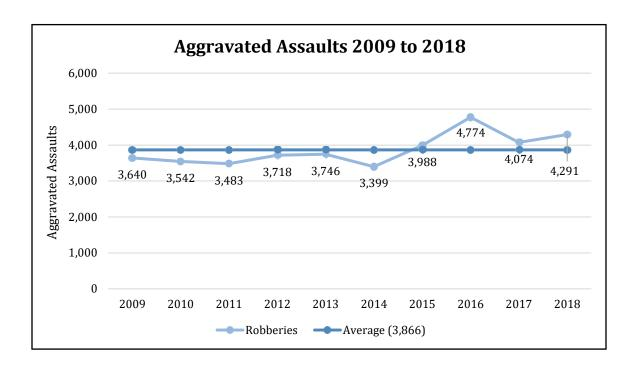


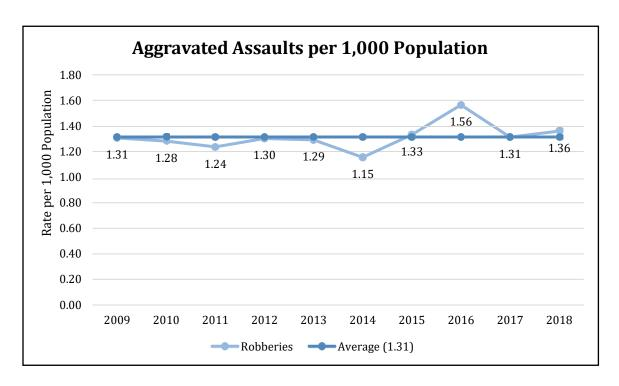
Robberies



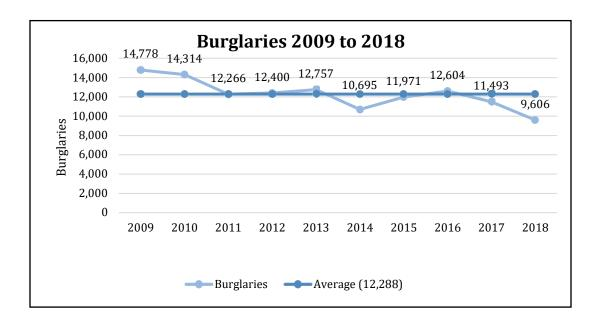


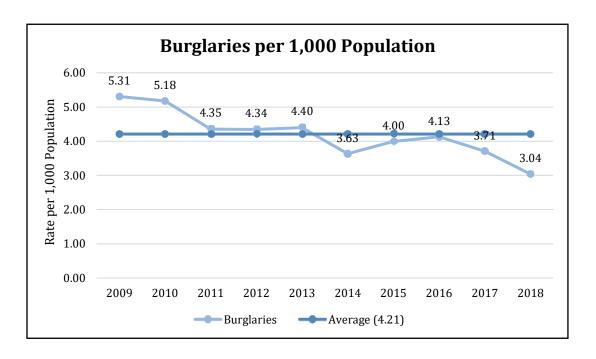
Aggravated Assaults



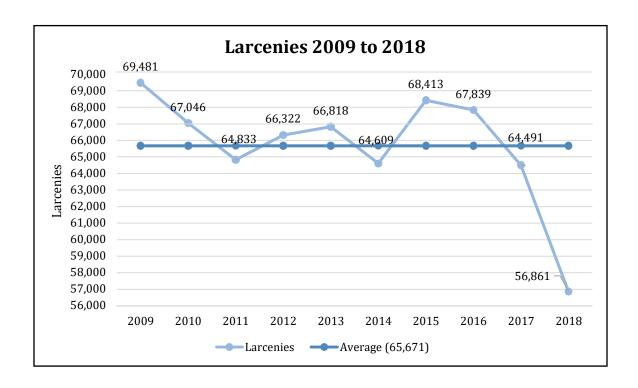


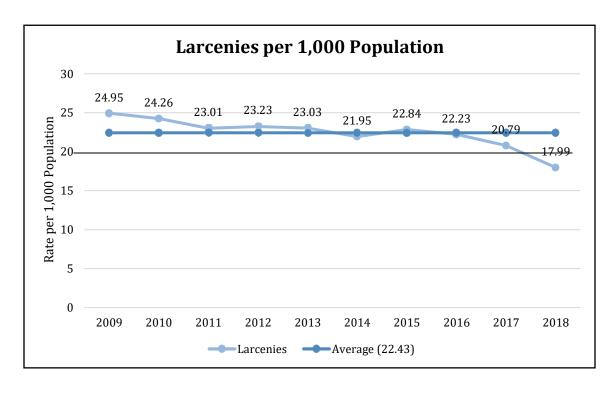
Burglaries



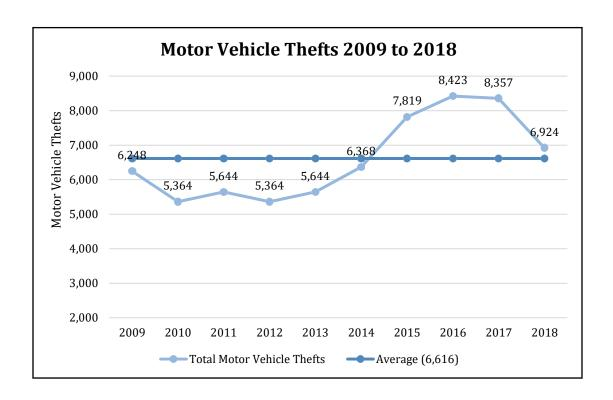


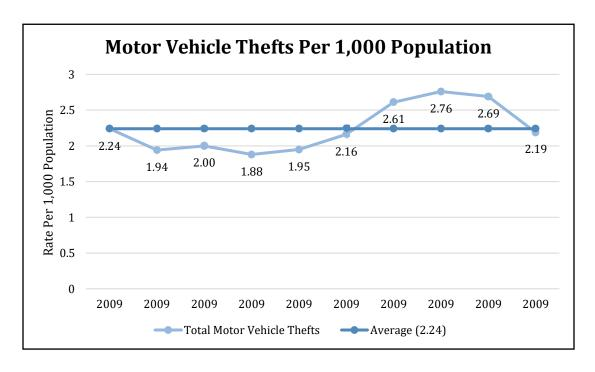
Larcenies





Motor Vehicle Thefts

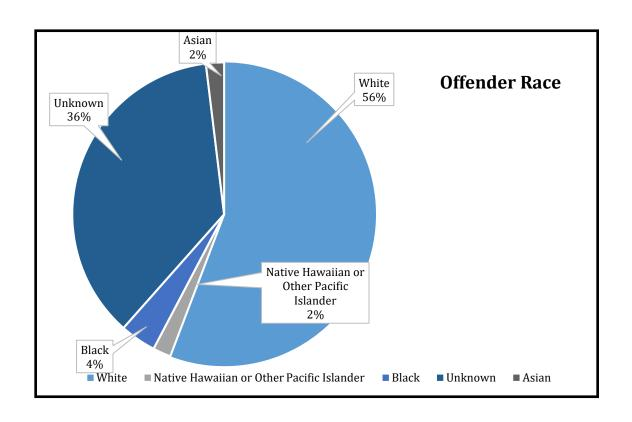


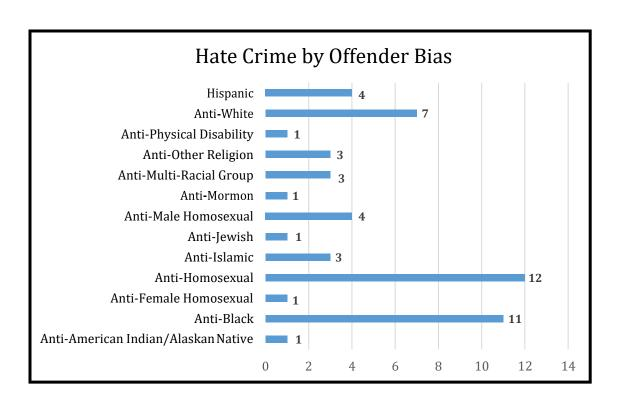


Hate Crimes

A criminal offense committed against a person or property which is motivated, in whole or in part, by the offender's bias against a race, religion, ethnic/national origin group, sexual orientation group, or disability. *Total reflects the number of victims in an incident, not the number of incidents.*

County/Agency	Aggravated Assault	All Other Larceny	Burglary/Breaking & Entering	Destruction/Damage/ Vandalism of Property	Impersonation	Intimidation	Simple Assault	Wire Fraud	Grand Total
Carbon County Total	0	3	0	0	0	2	0	0	5
Price PD	0	3	0	0	0	2	0	0	5
Davis County Total	1	0	0	2	0	2	4	1	10
Bountiful PD	0	0	0	1	0	0	0	0	1
Clearfield PD	0	0	0	0	0	1	0	0	1
Layton PD	0	0	0	1	0	1	3	0	5
West Bountiful PD	1	0	0	0	0	0	1	0	2
Woods Cross PD	0	0	0	0	0	0	0	1	1
Salt Lake County Total	2	3	2	4	0	4	10	0	25
Salt Lake City PD	1	3	2	4	0	4	9	0	23
South Salt Lake PD	0	0	0	0	0	0	1	0	1
Draper PD	1	0	0	0	0	0	0	0	1
Uintah County Total	0	0	0	2	0	0	0	0	2
Vernal PD	0	0	0	2	0	0	0	0	2
Utah County	1	0	0	0	1	0	0	0	2
Saratoga Springs PD	1	0	0	0	1	0	0	0	2
Washington County Total	1	0	0	0	0	1	1	0	3
St George PD	1	0	0	0	0	0	0	0	1
Hurricane PD	0	0	0	0	0	1	0	0	1
Washington City PD	0	0	0	0	0	0	1	0	1
Wayne County Total	0	0	0	0	0	1	0	0	1
Wayne County Sheriff	0	0	0	0	0	1	0	0	1
State Agencies Total	1	0	0	2	0	0	1	0	4
Utah Transit Authority PD	1	0	0	2	0	0	0	0	3
Utah Highway Patrol	0	0	0	0	0	0	1	0	1
Grand Total	6	6	2	10	1	10	16	1	52





Bias Type and Offense									
Bias Type	Aggravated Assault	All Other Larceny	Burglary/Breaking & Entering	Destruction/Damage /Vandalism of Property	Impersonation	Intimidation	Simple Assault	Wire Fraud	Grand Total
Anti-American			•	•	•		1		
Indian/Alaskan Native	0	0	0	0	0	0	1	0	1
Anti-Black	1	0	0	2	0	4	4	0	11
Anti-Female Homosexual	0	0	0	1	0	0	0	0	1
Anti-Homosexual	0	3	2	0	0	1	6	0	12
Anti-Islamic	1	0	0	0	0	2	0	0	3
Anti-Jewish	0	0	0	1	0	0	0	0	1
Anti-Male Homosexual	1	0	0	0	0	1	2	0	4
Anti-Mormon	0	0	0	1	0	0	0	0	1
Anti-Multi-Racial Group	0	0	0	3	0	0	0	0	3
Anti-Other Religion	0	0	0	1	0	2	0	0	3
Anti-Physical Disability	0	0	0	1	0	0	0	0	1
Anti-White	1	3	0	0	0	0	2	1	7
Anti-Hispanic	2	0	0	0	1	0	1	0	4
Grand Total	6	6	2	10	1	10	16	1	52

THE UTAH DEPARTMENT OF PUBLIC SAFETY WOULD LIKE TO REMEMBER THE FOLLOWING LAW ENFORCEMENT OFFICER WHO WAS KILLED IN THE LINE OF DUTY IN 2018:

Officer David Romrell South Salt Lake Police Department November 24, 2018



Law Enforcement Officers Killed and Assaulted

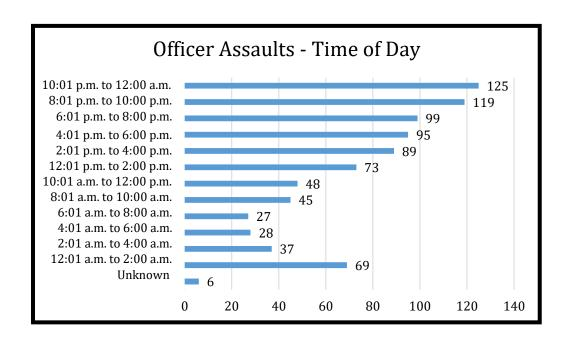
When reviewing the information on Law Enforcement Officers Killed and Assaulted (LEOKA) the following needs to be considered:

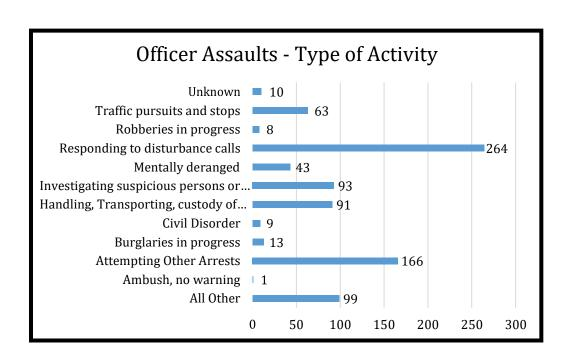
- The data in the tables and charts reflect the number of victim officers, not the number of incidents or weapons used.
- The UCR program considers any part of the body that can be used as weapons (such as hands, fists, or feet) to be personal weapons and designates them as such in its data.
- Not all agencies submit data on the number of officers assaulted in their jurisdiction.

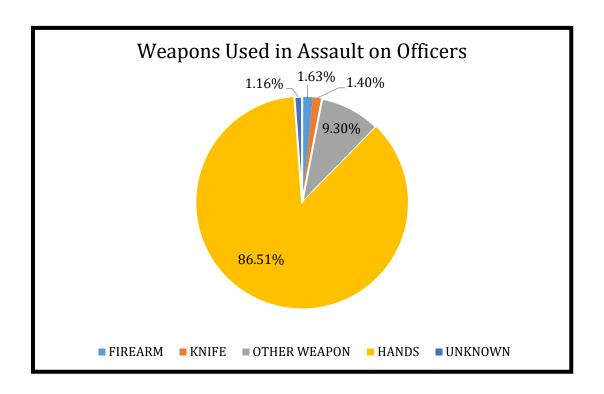
Assault with Inju	ıry	
Assaults without personal		
injury	646	75.12%
Assaults with personal		
injury	192	22.33%
Unknown	22	2.56%
Grand Total	860	100.00%

Assaults on Officers - Cleared 2018					
Offenses	860				
Cleared	670				
Clearance Rate	77.91%				
Note: An offense cleare	d in 2018				
may have occurred in a previous					
year.					

Type of Assignment				
Assignment	Assaults			
Two Officer Vehicle	21			
One Officer Vehicle -				
Alone	158			
One Officer Vehicle -				
Assisted	547			
Special Assignment -				
Alone	11			
Special Assignment -				
Assisted	31			
Other - Alone	16			
Other -Assisted	76			
Total	860			







Law Enforcement Employees per Agency

Because of law enforcement's varying service requirements and functions as well as the diverse demographic traits and characteristics of jurisdictions, use caution when drawing comparisons between agency staffing levels based upon police employment data from the UCR program. It must be remembered that the totals given for sworn officers for any particular agency reflect not only the patrol officers on the street but also officers assigned to various other duties such as those in administrative and investigative positions as well as those assigned to special teams.

Data Collection:

- Each year, law enforcement agencies in Utah report the total number of sworn law enforcement officers and civilians in their agency as of October 31ST to the UCR program.
- The UCR program defines law enforcement officers as full-time, sworn personnel that possess full arrest powers, and carry a weapon. Their primary duties include responding to routine calls for police service, emergency situations, or crime scenes; performing routine patrol; rendering emergency services, enforcing criminal laws and traffic regulations; and investigating violations of criminal laws and traffic accidents. These employees' salaries are paid from law enforcement funds. In addition, correctional officers and police cadets are included in the officer counts *only* if they are sworn and possess full arrest powers.
- Civilian counts are inclusive of all full-time employees of the agency, e.g., dispatchers, clerks, and meter attendants. The se employees' salaries are paid from law enforcement funds. Furthermore, correctional officers or jailers that have no police or arrest powers outside the jail are counted as civilians as long as their salaries are paid from the funds of the law enforcement agency.

Overview:

- In 2018, sworn officers accounted for 70.88% of all law enforcement personnel in Utah.
- The number of full-time law enforcement employees (civilian and sworn) per 1,000 inhabitants in Utah for 2018 was 2.07; the rate of sworn officers was 1.47 per 1,000. The UCR program computes these rates by taking the number of employees, dividing by the population of an agency's jurisdiction, and multiplying by 1,000. These numbers do not include the agencies that did not submit employee data in 2018.
- Female employees accounted for 60.01% of all full-time civilian law enforcement employees in 2018.
- Males accounted for 92.29% of all full-time sworn law enforcement officers in 2018.
- As of October 31, 2018 there were 4,633 sworn law enforcement officers in Utah. Female officers made up 7.71% (357 officers) with male officers making up 92.29% (4,276) of the sworn law enforcement officers employed full-time in Utah. *These numbers do not include the agencies that did not submit employee data in 2018.*

Law Enforcement Employees per Agency						
Agency Name	Population	Full Time Employees Per 1,000	ne Law ent es	Total Full Time Civilian Employees	Total Employees	
BEAVER COUNTY SHERIFF	6,367	11.31	21	51	72	
DOVELDED COUNTY CHEDIEE	16 206	N.	lo Data Sul	amittad		
BOX ELDER COUNTY SHERIFF BRIGHAM CITY PD	16,396 19,362	1.45	24	4	28	
TREMONTON PD	8,764	1.43	10	2	12	
GARLAND PD	2,541		lo Data Sul		12	
MANTUA PD	843		lo Data Sul			
WILLARD PD	1,872	4.27	7	1	8	
PERRY PD	5,043	1.59	7	1	8	
BOX ELDER COUNTY TOTALS	54,821	1.02	48	8	56	
	- /-	-	-	-		
CACHE COUNTY SHERIFF	47,610	2.75	43	88	131	
LOGAN PD	51,508	1.61	53	30	83	
NORTH PARK PD	15,713	0.64	8	2	10	
SMITHFIELD PD	11,637	N	lo Data Sul	omitted		
UTAH STATE UNIVERSITY PD			14	7	21	
CACHE-RICH DRUG TASK FORCE			6	1	7	
CACHE COUNTY TOTALS	126,468	1.99	124	128	252	
			T			
CARBON COUNTY SHERIFF	6,774	7.68	28	24	52	
PRICE PD	8,201	2.44	18	2	20	
HELPER PD	2,075	2.89	5	1	6	
WELLINGTON PD	1,592		lo Data Sul			
EAST CARBON PD	1,558	2.57	4	0	4	
UTAH STATE UNIVERSITY-			2	0	2	
CARBON COUNTY TOTALS	20,200	4.16	57	27	2 84	
CARDON COUNTI TOTALS	20,200	4.10	37	27	04	
DAGGETT COUNTY SHERIFF	1,026	3.90	3	1	4	
The state of the s	2,020	0.70				
DAVIS COUNTY SHERIFF	29,105	10.41	196	107	303	
BOUNTIFUL PD	44,317	1.29	38	19	57	
CLEARFIELD PD	31,558	0.00				
LAYTON PD	78,052	1.41	80	30	110	
CENTERVILLE PD	18,013	1.05	16	3	19	
FARMINGTON PD	25,006	N	lo Data Sul	omitted		
KAYSVILLE PD	32,404	0.89	26	3	29	
NORTH SALT LAKE PD	21,190	1.32	24	4	28	
SUNSET PD	5,304	1.70	8	1	9	
WEST BOUNTIFUL PD	5,705	1.93	10	1	11	
WOODS CROSS PD	11,600	1.64	17	2	19	

Law Enforcement Employees per Agency							
Agency Name	Population	Full Time Employees Per 1,000	Total Full Time Law Enforcement Employees	Total Full Time Civilian Employees	Total Employees		
CLINTON PD	22,179	N	lo Data Sul	omitted			
SYRACUSE PD	30,301	0.86	24	2	26		
DAVIS COUNTY TASK FORCE			0	1	1		
DAVIS COUNTY TOTALS	354,734	1.73	439	173	612		
	1						
DUCHESNE COUNTY SHERIFF	13,332	4.73	28	35	63		
ROOSEVELT PD	6,962	1.72	11	1	12		
DUCHESNE COUNTY TOTALS	20,294	3.70	39	36	75		
EMERY COUNTY SHERIFF	9,980	N					
GARFIELD COUNTY SHERIFF	5,076	N	lo Data Sul	omitted			
GRAND COUNTY SHERIFF	4,481	6.92	17	14	31		
MOAB PD	5,274		Io Data Sul		31		
GRAND COUNTY TOTALS	9,755	3.18	17	14	31		
UMIND COUNTY TOTALS),733	5.10	17	17	J1_		
IRON COUNTY SHERIFF	9,571	8.57	35	47	82		
CEDAR CITY PD	32,242	1.40	39	6	45		
PAROWAN PD	3,073	1.95	5	1	6		
SOUTHERN UTAH UNIVERSITY PD	- , -		lo Data Sul	omitted			
BRAIN HEAD MARSHAL	91	N	lo Data Sul	omitted			
ENOCH PD	6,892	4.06	5	23	28		
IRON COUNTY TOTALS	51,869	3.10	84	77	161		
	•						
JUAB COUNTY SHERIFF	5,396	N	lo Data Sul	omitted			
NEPHI PD	6,037	2.15	10	3	13		
JUAB COUNTY TOTALS	11,433	1.14	10	3	13		
KANE COUNTY SHERIFF	2,414	19.47	22	25	47		
KANAB PD	4,729	1.69	7	1	8		
BIG WATER MARSHAL	500	2.00	1	0	1		
KANE COUNTY TOTALS	7,643	7.33	30	26	56		
MILLARD COUNTY SHERIFF	12,949	4.17	31	23	54		
MORGAN COUNTY SHERIFF	12,289	1.06	11	2	13		
PIUTE COUNTY SHERIFF	1,405	3.56	4	1	5		

Law Enforcement Employees per Agency							
Agency Name	Population	Full Time Employees Per 1,000	Total Full Time Law Enforcement Employees	Total Full Time Civilian Employees	Total Employees		
RICH COUNTY SHERIFF	2,418	4.14	4	6	10		
UNIFIED POLICE DEPT. OF GREATER SALT LAKE	312,840	1.79	406	154	560		
MURRAY PD SALT LAKE CITY PD	49,675 202,633	1.75 2.88	74 474	13 109	87 583		
SOUTH SALT LAKE PD	25,160	2.70	57	119	68		
SANDY PD	97,057	1.30	100	26	126		
WEST JORDAN PD	115,392	1.27	114	32	146		
UNIVERSITY OF UTAH PD	-,		33	12	45		
DRAPER PD	46,257	1.21	44	12	56		
SOUTH JORDAN PD	74,321	0.87	58	7	65		
BLUFFDALE PD	14,648	0.82	12	0	12		
ALTA MARSHAL	385	20.78	4	4	8		
WEST VALLEY CITY PD	137,132	1.82	207	43	250		
GRANITE SCHOOL DISTRICT PD			21	5	26		
UNIFIED FIRE AUTHORITY INVESTIGATIONS			6	1	7		
COTTONWOOD HEIGHTS PD	34,054	1.44	40	9	49		
HERRIMAN PD	44,877		lo Data Sul		2000		
SALT LAKE COUNTY TOTALS	1,154,431	1.81	1650	438	2088		
SAN JUAN COUNTY SHERIFF	9,746	2.98	13	16	29		
BLANDING PD	3,737	N	lo Data Sul				
MONTICELLO PD	1,995	N	lo Data Sul	bmitted			
SAN JUAN COUNTY TOTALS	15,478	1.87	13	16	29		
SANPETE COUNTY SHERIFF	11 142	E 21	25	าา	۲o		
EPHRAIM PD	11,143 7,302	5.21 0.96	6	33	58 7		
FAIRVIEW PD	1,314		lo Data Sul	_	/		
FOUNTAIN GREEN PD	1,314	0.88	1	0	1		
GUNNISON PD	3,539	1.70	4	2	6		
MORONI PD	1,510		Io Data Sul		<u> </u>		
MT. PLEASANT PD	3,440	1.16	4	0	4		
SPRING CITY PD	1,053		lo Data Sul	·			
SANPETE COUNTY TOTALS	30,435	2.50	40	36	76		
CEMED COUNTY CHEDIES	10.000	ъ.	In Data C. 1	am:44 - J			
SEVIER COUNTY SHERIFF	10,068		lo Data Sul		1.0		
RICHFIELD PD	7,777	2.06	Io Data Sul	mitted	16		
AURORA PD	1,047	<u>l</u>	lo Data Sul	omnued			

Law Enforcement Employees per Agency							
Agency Name	Population	Full Time Employees Per 1,000	Total Full Time Law Enforcement Employees	Total Full Time Civilian Employees	Total Employees		
SALINA PD	2,560	N	lo Data Sul	mitted			
SEVIER COUNTY TOTALS	21,452	0.75	15	1	16		
	T	T		· · · · · · · · · · · · · · · · · · ·			
UTAH TRANSIT AUTHORITY PD			81	9	90		
UTAH DIVISION OF WILDLIFE RESOURCES			No Dat	ta Submi	tted		
UTAH STATE PARKS AND							
RECREATION			56	1	57		
UTAH HIGHWAY PATROL			516	118	634		
STATE AGENCY TOTALS			653	128	781		
CANAL AND COMPANY CAND AND	24.242	2.44	F	4.4	0.7		
SUMMIT COUNTY SHERIFF	31,213	3.11	56	41	97		
KAMAS PD	2,226		lo Data Sul		2.6		
PARK CITY PD	8,491	4.24	32	4	36		
SUMMIT COUNTY TOTALS	41,930	3.17	88	45	133		
TOOELE COUNTY SHERIFF	20,512	4.53	26	67	93		
TOOELE PD	35,065	1.17	35	6	41		
GRANTSVILLE PD	11,326	1.32	13	2	15		
WENDOVER PD	1,461		lo Data Sul				
STOCKTON PD	680		lo Data Sul				
TOOELE COUNTY TOTALS	69,044	2.16	74	75	149		
UINTAH COUNTY SHERIFF	23,087	3.16	24	49	73		
VERNAL PD	10,484	2.19	20	3	23		
NAPLES PD	2,098	3.81	7	1	8		
UINTAH COUNTY TOTALS	35,669	2.92	51	53	104		
	T	Γ		· ·			
UTAH COUNTY SHERIFF	60,404	6.44	152	237	389		
AMERICAN FORK PD	40,366	1.14	39	7	46		
LEHI PD	65,125	0.91	53	6	59		
OREM DPS	99,221	1.20	86	33	119		
PAYSON PD	20,079	1.15	20	3	23		
PLEASANT GROVE PD	39,641	0.93	28	9	37		
PROVO PD	117,986		lo Data Sul				
SPANISH FORK PD	40,095	1.00	36	4	40		
SPRINGVILLE PD	33,824	1.03	25	10	35		
LONE PEAK PD	29,969	0.90	22	5	27		
SALEM PD	8,496		Io Data Sul				
SANTAQUIN PD	13,548	1.03	13	1	14		

Law Enforceme	nt Employee	es per Age	ency		
Agency Name	Population	Full Time Employees Per 1,000	Total Full Time Law Enforcement Employees	Total Full Time Civilian Employees	Total Employees
BRIGHAM YOUNG UNIVERSITY PD			No Dat	ta Submi	tted
LINDON PD	11,099	1.53	15	2	17
MAPLETON PD	10,041	1.00	9	1	10
UTAH VALLEY UNIVERSITY PD			No Dat	ta Submi	tted
UTAH COUNTY MAJOR CRIMES TASK FORCE			0	1	1
UTAH COUNTY ATTORNEY INVESTIGATIONS DIVISION			5	2	7
SARATOGA SPRINGS PD	31,786	0.88	25	3	28
UTAH COUNTY TOTALS	621,680	1.37	528	324	852
WASATCH COUNTY SHERIFF	17,110	3.45	29	30	59
HEBER CITY PD	16,527	1.63	22	5	27
WASATCH COUNTY TOTALS	33,637	2.56	51	35	86
WASHINGTON COUNTY SUEDIES	14,273	N	o Data Sul	mitted	
WASHINGTON COUNTY SHERIFF ST. GEORGE PD	86,202	1.83	109	49	158
HURRICANE PD	17,676	1.58	25	3	28
LA VERKIN PD	4,387	1.14	4	1	5
SPRINGDALE PD	601	14.98	8	1	9
WASHINGTON CITY PD	27,705	1.19	24	9	33
HILDALE PD	2,949	4.07	7	5	12
DIXIE STATE UNIVERSITY PD	2,717	1.07	7	2	9
SANTA CLARA/IVINS PUBLIC					
SAFETY	16,671	0.90	14	1	15
WASHINGTON COUNTY TOTALS	170,464	1.58	198	71	269
MANNE COUNTY CHEDIEF	2.720	N	la Data Cul		
WAYNE COUNTY SHERIFF	2,720	IN	o Data Sul	omittea	
WEBER COUNTY SHERIFF	65,907	0.96	62	1	63
OGDEN PD	87,616	1.99	139	35	174
ROY PD	38,834	1.13	38	6	44
SOUTH OGDEN PD	17,174	1.46	22	3	25
NORTH OGDEN PD	19,771	1.01	17	3	20
RIVERDALE PD	8,795	2.50	19	3	22
WEBER STATE UNIVERSITY PD	2,1. 2.3		13	2	15
HARRISVILLE PD	6,678	1.65	10	1	11
PLEASANT VIEW PD	10,663	0.84	9	0	9
WEBER MORGAN NARCOTICS STRIKE FORCE*		Reported	l under ho	me agen	cy ORI
WEBER COUNTY TOTALS	255,438	1.50	329	54	383

Law Enforcement Employees per Agency							
Agency Name	Population	Full Time Employees Per 1,000	Total Full Time Law Enforcement Employees	Total Full Time Civilian Employees	Total Employees		
GRAND TOTALS	3,161,105	2.07	4,633	1,903	6,536		

^{*}Some task forces report their employee counts under the originating or home agency.

Glossary

The following terms are defined according to the FBI's Uniform Crime Reporting program. These definitions may be found in the FBI's Summary Reporting System User Manual and the NIBRS User Manual located at www.ucr.fbi.gov.

Adult: An individual 18 years of age or older.

Aggravated Assault: An unlawful attack by one person upon another wherein the offender uses a weapon or displays it in a threatening manner, or the victim suffers obvious severe or aggravated bodily injury involving apparent broken bones, loss of teeth, possible internal injury, severe laceration, or loss of consciousness.

All Other Offenses: All crimes that are not Group A offenses and not included in one of the specifically named Group B crime categories, excluding traffic offenses. Agencies that submit Summary based data record all arrests that cannot be categorized under any other Part II category in "All Other Offenses".

American Indian or Alaska Native- Race: A person having origins in any of the original peoples of North and South America (including Central America) and who maintains cultural identification through tribal affiliation or community recognition. The other four categories of race are Asian, Black or African American, Native Hawaiian or Other Pacific Islander, and White.

Arson: To unlawfully and intentionally damage or attempt to damage any real or personal property by fire or incendiary device.

Asian- Race: A person having origins in any of the original peoples of the Far East, Southeast Asia, the Indian subcontinent including, for example, Cambodia, China, India, Japan, Korea, Malaysia, Pakistan, the Philippine Islands, Thailand, and Vietnam. The other four categories of race are American Indian or Alaska Native, Black or African American, Native Hawaiian or Other Pacific Islander, and White.

Bad Checks: Knowingly and intentionally writing and/or negotiating checks drawn against insufficient or nonexistent funds. Does not include counterfeit checks or forged checks.

Black or African American- Race: A person having origins in any of the black racial groups of Africa. The other four categories of race are American Indian or Alaska Native, Asian, Native Hawaiian or Other Pacific Islander, and White.

Blackmail: see Extortion/Blackmail

Bribery: The offering, giving, receiving, or soliciting of anything of value (e.g. a bribe, gratuity, or kickback) to sway the judgment or action of a person in a position of trust or influence.

Burglary/Breaking and Entering: The unlawful entry into a building or other structure with the intent to commit a felony or a theft.

Clearance: Incidents may be cleared by arrest or by exceptional means:

Clearance by arrest: An offense is cleared by arrest or solved for crime reporting purposes when at least one person is 1) arrested, 2) charged with the commission of the offense; and then turned over to the court for prosecution (whether following arrest, court summons, or police notice). Although no physical arrest is made, a clearance may occur when the offender is a person under 18 years of age and is cited to appear in juvenile court or before other juvenile authorities.

Clearance by Exception: The FBI's Uniform Crime Reporting Program states that "in certain situations, law enforcement is not able to follow the three outlined steps under 'clearance by arrest' to clear offenses known to them". However, "if the following questions can be answered 'yes', the offense is considered to be 'Cleared by Exception':

- 1. Has the investigation definitely established the identity of the offender?
- 2. Is there enough information to support an arrest, charge, and turning over to the court for prosecution?
- 3. Is the exact location of the offender known so that the subject could be taken into custody now?
- 4. Is there some reason outside law enforcement control that precludes arresting, charging, and prosecuting the offender?

Some examples of exceptional clearance situations (these examples are not all inclusive):

- Death of the offender (suicide, killed by law enforcement, murder-suicide situation, natural causes)
- Deathbed confession by offender
- Offender already in custody or serving sentence for another offense
- Extradition denied
- Victim refuses to cooperate in prosecution
- The handing over of a juvenile offender to his/her parents in instances involving minor offenses where no referral is made to juvenile court

Consumable Goods: Expendable items used by humans for nutrition, enjoyment, or hygiene (e.g., food, non-alcoholic beverages, grooming products, cigarettes, firewood, etc.)

Counterfeiting/Forgery: The altering, copying, or imitation of something, without authority or right, with the intent to deceive or defraud by passing the copy or thing altered or imitated as that which is original or genuine; or, the selling, buying, or possession of an altered, copied, or imitated thing with the intent to deceive or defraud.

Crime Rate Per 1,000: Number of crimes committed for every 1,000 residents. Breaking down the number of crimes by size of population is one way to gauge how an agency's crime rates compare with those of other agencies. Crime Rate per 1,000 is calculated by dividing the agency's number of crimes by the agency's population and multiplying the result by 1,000. ((Crimes/Population) *1,000)

Curfew/Loitering/Vagrancy Violations: The violation of a court order, regulation, ordinance, or law requiring the withdrawal of persons from the streets or other specified areas; prohibiting persons from remaining in an area or place in an idle or aimless manner; or prohibiting persons from going place to place without visible means of support.

Dangerous Nonnarcotic Drugs: The drug category "Dangerous Non-narcotic Drugs" includes drugs such as barbiturates, Benzedrine, etc.

Destruction/Damage/Vandalism of Property: To willfully or maliciously destroy, damage, deface, or otherwise injure real or personal property without the consent of the owner or the person having custody or control of it.

Disorderly Conduct: Any behavior that tends to disturb the public peace or decorum, scandalize the community, or shock the public sense of morality.

Driving Under the Influence: Driving or operating a motor vehicle or common carrier while mentally or physically impaired as the result of consuming an alcoholic beverage or using a drug or narcotic. This offense includes driving while intoxicated and operating an airplane, boat, bus, streetcar, train, etc., while under the influence.

Drug/Narcotic Offenses: The violation of laws prohibiting the production, distribution, and/or use of certain controlled substances and the equipment or devices utilized in their preparation and/or use.

Drug/Narcotic Violations: The unlawful cultivation, manufacture, distribution, sale, purchase, use, possession, transportation, or importation of any controlled drug or narcotic substance.

Drug Equipment Violations: The unlawful manufacture, sale, purchase, possession, or transportation of equipment or devices utilized in preparing and/or using drugs or narcotics.

Drunkenness: To drink alcoholic beverages to the extent that one's mental faculties and physical coordination are substantially impaired. This offense does not include Driving Under the Influence, but does include drunk and disorderly, common drunkard, habitual drunkard, and intoxication.

Embezzlement: The unlawful misappropriation by an offender to his/her own use or purpose of money, property, or some other thing of value entrusted to his/her care, custody, or control.

Extortion/Blackmail: To unlawfully obtain money, property, or any other thing of value, either tangible or intangible, through the use or threat of force, misuse of authority, threat of criminal prosecution, threat of destruction of reputation or social standing, or through other coercive means.

Family Offenses, Nonviolent: Unlawful, nonviolent acts by a family member (or legal guardian) that threaten the physical, mental, or economic well-being or morals of another family member and that are not classifiable as other offenses, such as Assault, Incest, and Statutory Rape. This offense includes: abandonment, desertion, neglect, nonsupport, nonviolent abuse, and nonviolent cruelty to other family members. It also includes the nonpayment of court-ordered alimony, as long as it is not illegal within the reporting jurisdiction.

Firearms: Weapons that fire a projectile by force of an explosion, e.g., handguns, rifles, shotguns, assault rifles, semiautomatics, homemade guns, flare guns, etc. This does not include "BB," pellet, or gas-powered guns.

Fondling: The touching of the private body parts of another person for the purpose of sexual gratification, without the consent of the victim, including instances where the victim is incapable of giving consent because of his/her age or because of his/her temporary or permanent mental or physical incapacity. For NIBRS purposes, this falls under the category of "Sex Offenses".

Fraud: The intentional perversion of the truth for the purpose of inducing another person or other entity in reliance upon it to part with something of value or to surrender a legal right.

Gambling Offenses: To unlawfully bet or wager money or something else of value; assist, promote, or operate a game of chance for money or some other stake; possess or transmit wagering information; manufacture, sell purchase, possess, or transport gambling equipment, devices, or goods; or tamper with the outcome of a sporting event or contest to gain a gambling advantage.

Group A Offenses: Agencies that submit data using the National Incident Based Reporting (NIBRS) system submit detailed data on 24 "Group A" Offenses, which include: Arson, Assault Offenses, Bribery, Burglary, Counterfeiting/Forgery,

Destruction/Damage/Vandalism of Property, Drug/Narcotic Offenses, Embezzlement, Extortion/Blackmail, Fraud Offenses, Gambling Offenses, Homicide Offenses, Kidnapping/Abduction, Larceny/Theft Offenses, Motor Vehicle Theft, Pornography/Obscene Material, Prostitution Offenses, Robbery, Sex Offenses (Forcible), Sex Offenses (Non-forcible), Stolen Property Offenses, and Weapon Law Violations. In contrast, agencies that submit data using the Summary Based Reporting system only submit detailed data on the eight "Index Crimes".

Group B Offenses: Agencies that submit data using the National Incident Based Reporting (NIBRS) system submit arrest data on the 10 "Group B Offenses" of Bad Checks, Curfew/Loitering/Vagrancy Violations, Disorderly Conduct, DUI, Drunkenness, Family Offenses (Nonviolent), Liquor Law Violations, Peeping Tom, Trespass, and All Other Offenses.

Hate Crime: A criminal offense committed against a person or property which is motivated, in whole or in part, by the offender's bias against a race, religion, ethnic/national origin group, sexual orientation group, or disability.

Hispanic- Ethnicity: All persons of Mexican, Puerto Rican, Cuban, Central or South American, or other Spanish culture or origin, regardless of race. The other category of ethnicity is Non-Hispanic.

Homicide (Murder and Non-Negligent Manslaughter): The willful non-negligent killing of one human being by another.

Household Goods: Items normally used to furnish a residence; furniture, appliances, utensils, air conditioning/heating equipment, mailboxes, household lighting, etc. This does not include radios, televisions, DVD or CD players, etc.

Incest: Non-forcible sexual intercourse between persons who are related to each other within the degrees wherein marriage is prohibited by law. For NIBRS purposes, this falls under the category of "Sex Offenses, Non-Forcible/Consensual".

Index Crimes: "Index Crimes" (also referred to as "Part I Crimes") are the offenses of Homicide, Rape, Robbery, Aggravated Assault, Burglary, Larceny/Theft, Motor Vehicle Theft, and Arson.

Intimidation: To unlawfully place another person in reasonable fear of bodily harm through the use of threatening words and/or other conduct but without displaying a weapon or subjecting the victim to actual physical attack. This offense includes stalking. An offender can make threats associated with intimidation in person, over the phone, or in writing. (This may include threats against schools or threats of mass shootings.)

Jewelry/Precious Metals: Articles made of gold, silver, precious stones, etc. used for personal adornment e.g. bracelets, necklaces, rings, watches, platinum, loose gems, etc.

Juvenile: An individual 17 years of age or younger.

Kidnapping/abduction: The unlawful seizure, transportation, and/or detention of a person against his/her will or of a minor without the consent of his/her custodial parent(s) or legal guardian. This offense includes hostage and parental abduction situations.

Knife/Cutting Instrument: Any device that may be used as a knife or a cutting instrument, including, but not limited to: knives, razors, hatchets, axes, cleavers, scissors, glass, broken bottles, ice picks, etc.

Larceny/Theft: The unlawful taking, carrying, leading, or riding away of property from the possession or constructive possession of another person.

Liquor Law Violations: The violation of laws or ordinances prohibiting the manufacture, sale, purchase, transportation, possession, or use of alcoholic beverages. Does not include the separate offenses of Driving Under the Influence or Drunkenness.

Livestock: Domesticated animals raised for home use or profit e.g. cattle, chickens, hogs, horses, sheep, and bees. Household pets such as dogs and cats are only classified under this category if they are commercially raised for profit. Animals raised and/or used for illegal gambling, e.g., dogs, roosters, etc. would also fall under this designation.

Motor Vehicle: A self-propelled vehicle that runs on the surface of land and not on rails e.g., automobiles, buses, recreational vehicles, trucks, motorcycles, etc.

Motor Vehicle Theft: The theft of a motor vehicle.

Murder: see Homicide

National Incident Based Reporting (NIBRS): Incident Based Reporting (IBR or NIBRS) uses computerized data systems to collect details about the offenses, victims, offenders, property, and arrests involved in each crime incident. Because it gathers more detailed data than the traditional Summary reporting program, it is possible to analyze various aspects of the crime which is occurring in our society, and provide law enforcement administrators, elected officials, and other planners and policy makers with the precise information they need.

Native Hawaiian or Other Pacific Islander- Race: A person having origins in any of the original peoples of Hawaii, Guam, Samoa, or other Pacific Islands, e.g., individuals who are Carolinian, Fijian, Kosraean, Melanesian, Micronesian, Northern Mariana Islander, Palauan, Papua New Guinean, Ponapean (Pohnpelan), Polynesian, Solomon Islander, Tahitian, Tarawa Islander, Tokelauan, Tongan, Trukese (Chuukese), and Yapese. The other four categories of race are American Indian or Alaska Native, Asian, Black or African American, and White.

Negligent Manslaughter (Manslaughter by Negligence): The killing of another person through negligence. Includes killings resulting from hunting accidents, gun cleaning, children playing with guns etc., but does not include deaths of persons due to their own negligence, accidental deaths not resulting from gross negligence, and accidental traffic fatalities.

Non-Hispanic- Ethnicity: All persons, regardless of race, who do not fit the definition of the Hispanic ethnic group.

Opium or Cocaine and their Derivatives: The drug category "Opium or Cocaine and their Derivatives" includes the drugs of opium, cocaine, morphine, heroin, codeine, and other similar narcotics.

Part I Crimes: Part I Crimes (also referred to as "Index Crimes") are the offenses of Homicide, Rape, Robbery, Aggravated Assault, Burglary, Larceny/Theft, Motor Vehicle Theft, and Arson.

Part II Crimes: Part II Crimes encompass all other crime classifications outside those defined as Part I Crimes. Agencies that submit Summary based data collect only arrest data

for Part II Crimes. Part II crimes include: Simple Assaults, Counterfeiting/Forgery, Fraud, Embezzlement, Stolen Property Offenses, Vandalism, Weapons Offenses, Prostitution and Commercialized Vice, Sex Offenses (except rape, prostitution), Drug Abuse Violations, Gambling, Family Offenses (non-violent), DUI, Liquor Laws, Drunkenness, Disorderly Conduct, Vagrancy, Curfew and Loitering, and All Other Offenses.

Peeping Tom: To secretly look through a window, doorway, keyhole, or other aperture for the purpose of voyeurism.

Personal Weapons: Hands, fists, feet, arms, teeth, etc.

Pornography/Obscene Material: The violation of laws or ordinances prohibiting the manufacture, publishing, sale, purchase, or possession of sexually explicit material, e.g., literature or photographs.

Property Crimes: The offenses of Burglary, Larceny/Theft, Motor Vehicle Theft, and Arson.

Prostitution: To engage in commercial sex acts for anything of value.

Prostitution- Assisting or Promoting: To solicit customers or transport persons for prostitution purposes; to own, manage, or operate a dwelling or other establishment for the purpose of providing a place where prostitution is performed; or to otherwise assist or promote prostitution.

Prostitution Offenses: To unlawfully engage in or promote sexual activities for anything of value.

Rape: The carnal knowledge of a person, without the consent of the victim, including incidents where the victim is incapable of giving consent because of his/her age or because of his/her temporary or permanent mental or physical incapacity. As defined by the FBI UCR Program, rape is the penetration, no matter how slight, of the vaginal or anus with any body part or object, or oral penetration by a sex organ of another person, without the consent of the victim.

Robbery: The taking or attempting to take anything of value under confrontational circumstances from the control, custody, or care of another person by force or threat of force or violence and/or by putting the victim in fear of immediate harm.

Runaway: A person under 18 years of age who has left home without the permission of his/her parent(s) or legal guardian. *The FBI no longer collects runaway data as part of the FBI's UCR program.*

Sex Offenses: Any sexual act directed against another person, without the consent of the victim, including instances where the victim is incapable of giving consent. In NIBRS this includes the categories of Rape, Sodomy, Sexual Assault with an Object, and Fondling.

Sex Offenses, Non-Forcible or Consensual: Unlawful, non-forcible sexual intercourse. In NIBRS this includes the categories of Incest and Statutory Rape.

Sexual Assault with an Object: To use an object or instrument to unlawfully penetrate, however slightly, the genital or anal opening of the body of another person, without the consent of the victim, including instances where the victim is incapable of giving consent because of his/her age or because of his/her temporary or permanent mental or physical incapacity. For NIBRS purposes, this falls under the category of "Sex Offenses".

Simple Assault: An unlawful physical attack by one person upon another where neither the offender displays a weapon, nor the victim suffers obvious severe or aggravated bodily injury involving apparent broken bones, loss of teeth, possible internal injury, severe laceration, or loss of consciousness.

Simple Assault is NOT considered an "Index Crime" and simple assaults are not included in the breakdowns of "Index Crimes" or analyses of aggravated assaults. See the definition of Aggravated Assault.

Sodomy: Oral or anal sexual intercourse with another person, without the consent of the victim, including instances where the victim is incapable of giving consent because of his/her age or because of his/her temporary or permanent mental or physical incapacity. For NIBRS purposes, this falls under the category of "Sex Offenses".

Statutory Rape: Non-forcible sexual intercourse with a person who is under the statutory age of consent. For NIBRS purposes, this falls under the category of "Sex Offenses, Non-Forcible".

Stolen Property Offenses: Receiving, buying, selling, possessing, concealing, or transporting any property with the knowledge that it has been unlawfully taken, as by burglary, embezzlement, fraud, larceny, robbery, etc.

Synthetic Narcotics: The drug category "Synthetic Narcotics" includes all manufactured narcotics which can cause true drug addiction (Demerol, methadone, etc.).

Theft: see Larceny/Theft

Total Crime Index: Total number of "Index Crimes" or "Part I Crimes" reported by an agency.

Trespass of Real Property: To unlawfully enter land, a dwelling, or other real property.

Uniform Crime Reporting (UCR): The FBI's UCR program is a nationwide, cooperative statistical effort of law enforcement agencies reporting data on offenses reported or known. The UCR program provides a nationwide view of crime based on the submission of statistics by law enforcement agencies throughout the country. Data submitted in the Summary based program is mostly limited to the reporting of known "Index Crimes" and criminal arrest data. Data submitted in the National Incident Based Reporting (NIBRS) program gathers more detailed data than does the Summary based program. The FBI has determined to transition to a solely NIBRS reporting system by January 1, 2021.

Vagrancy: see Curfew/Loitering/Vagrancy Violations.

Vandalism: see Destruction/Damage/Vandalism of Property.

Violent Crimes: The offenses of Homicide, Rape, Robbery, and Aggravated Assault.

Weapon Law Violations: The violation of laws or ordinances prohibiting the manufacture, sale, purchase, transportation, possession, concealment, or use of firearms, cutting instruments, explosives, incendiary devices, or other deadly weapons.

White- Race: A person having origins in any of the original peoples of Europe, the Middle East, or North Africa. The other four categories of race are American Indian or Alaska Native, Asian, Black or African American, and Native Hawaiian or Other Pacific Islander.